

FIGURE 1: SOUTHEAST LRT – DOWNTOWN EAST

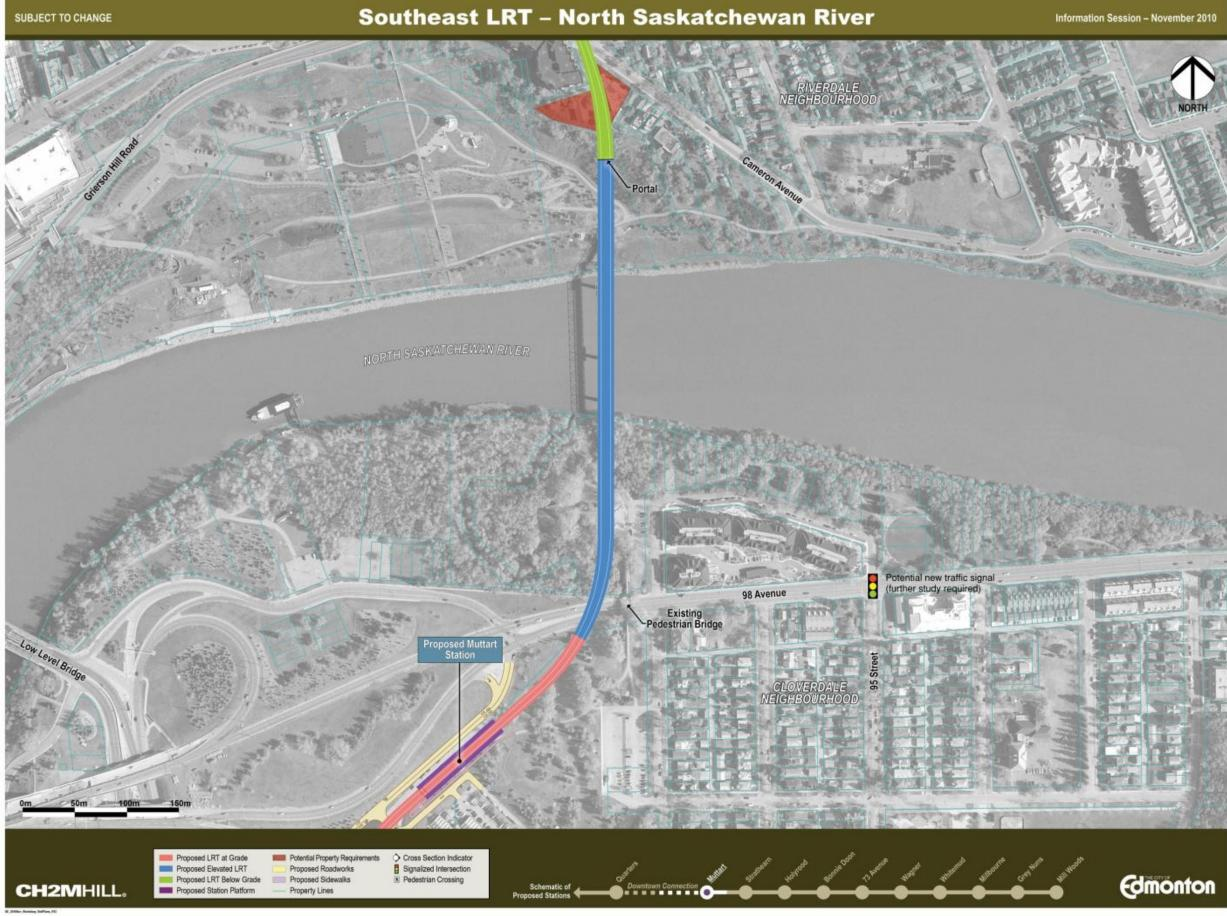


FIGURE 2: SOUTHEAST LRT – NORTH SASKATCHEWAN RIVER

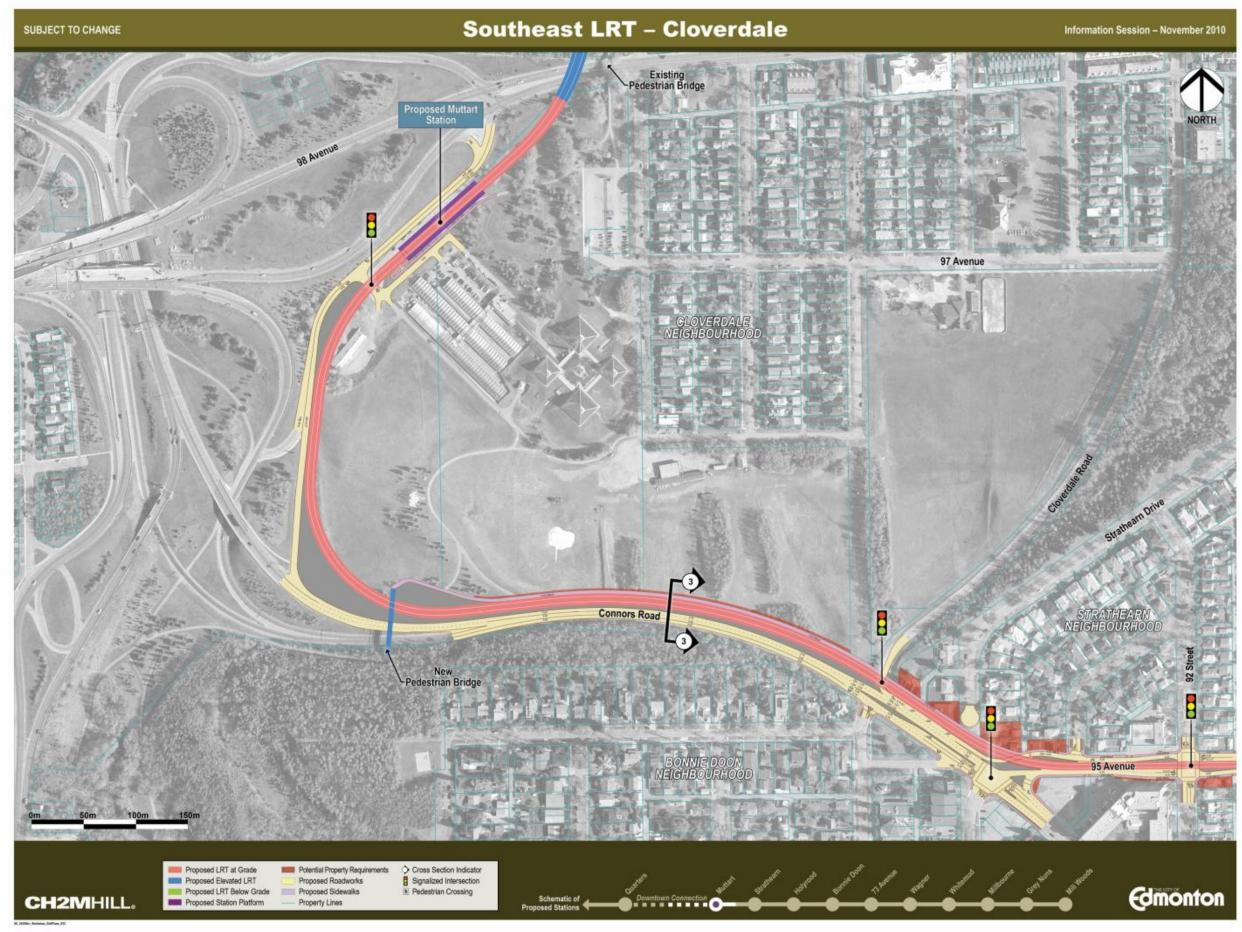


FIGURE 3: SOUTHEAST LRT – CLOVERDALE

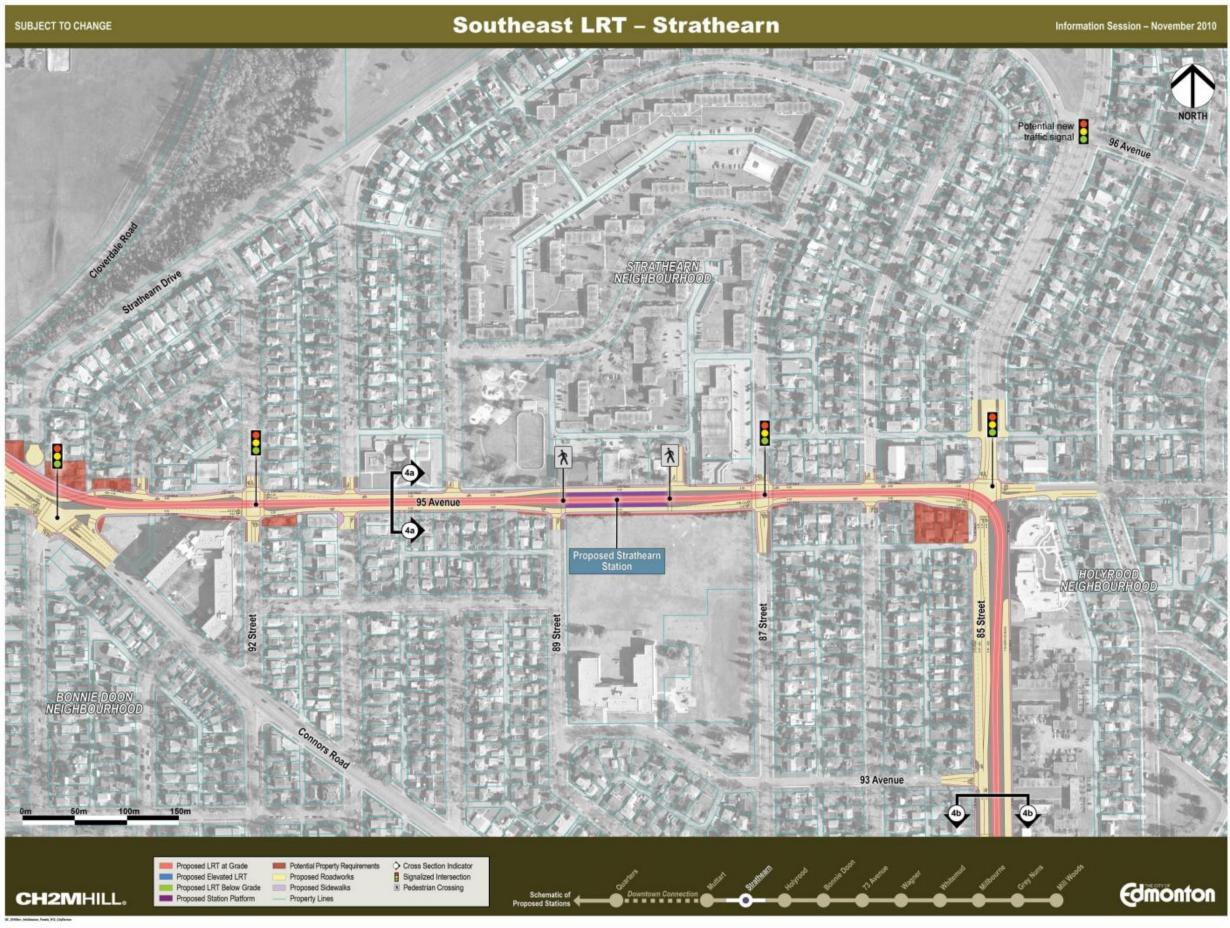


FIGURE 4: SOUTHEAST LRT – STRATHEARN

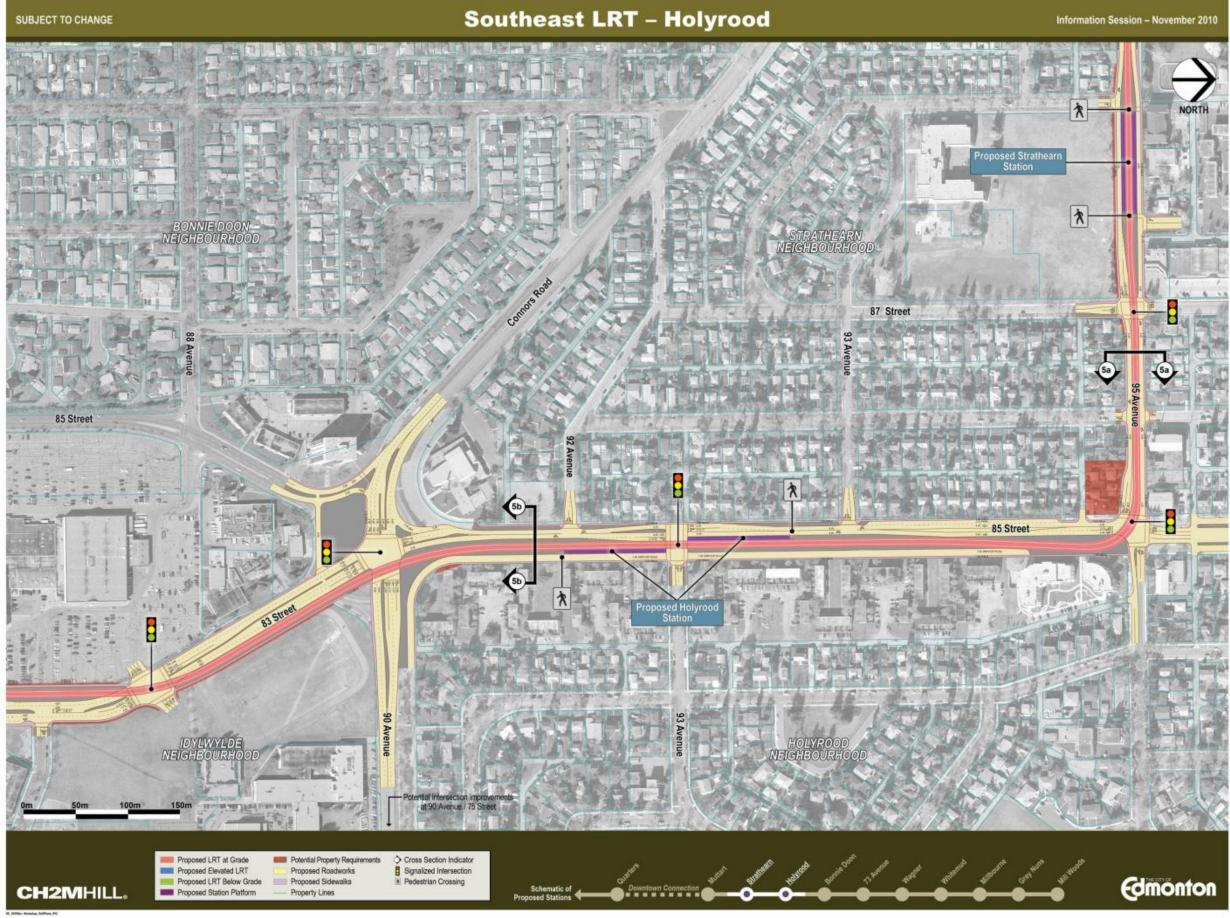


FIGURE 5: SOUTHEAST LRT – HOLYROOD

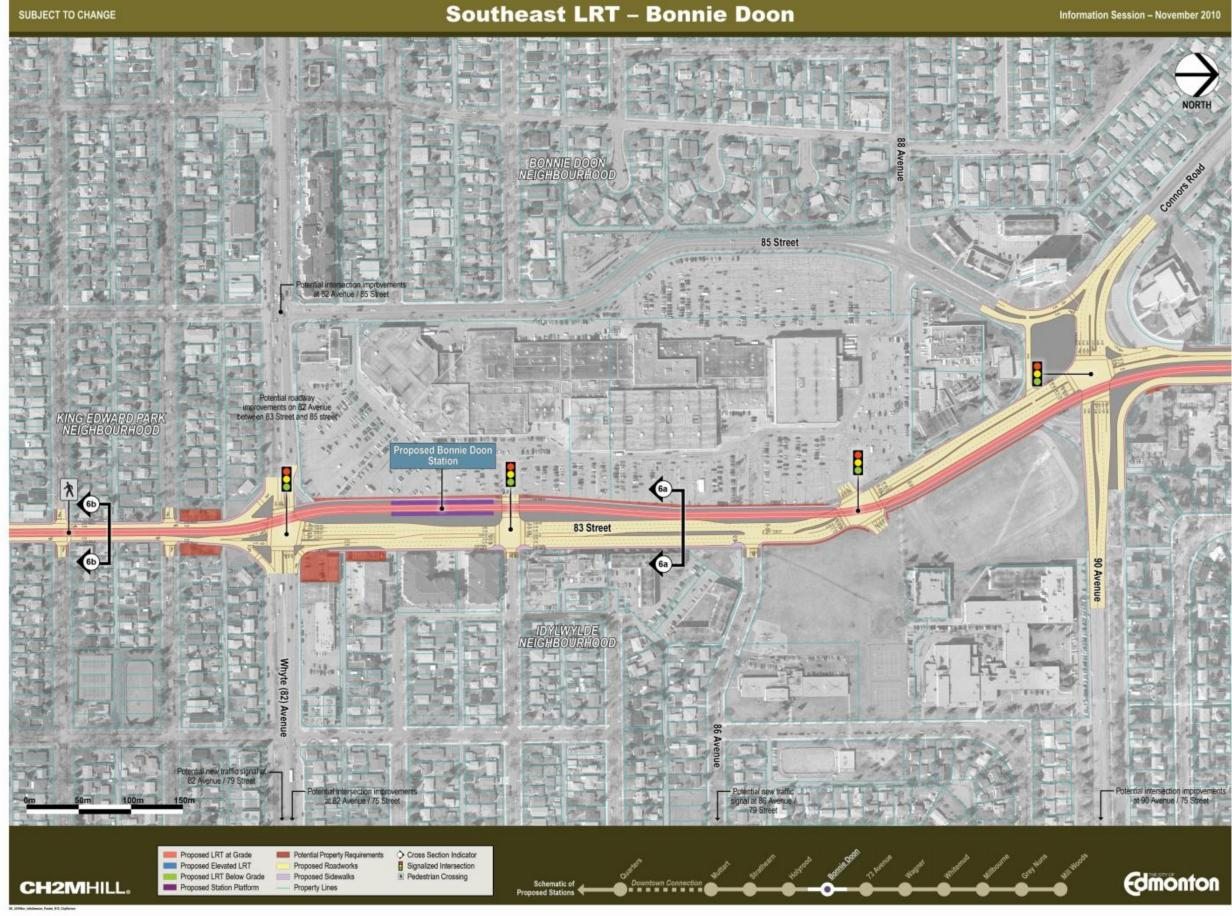


FIGURE 6: SOUTHEAST LRT – BONNIE DOON

SUBJECT TO CHANGE

Southeast LRT – Avonmore / King Edward Park

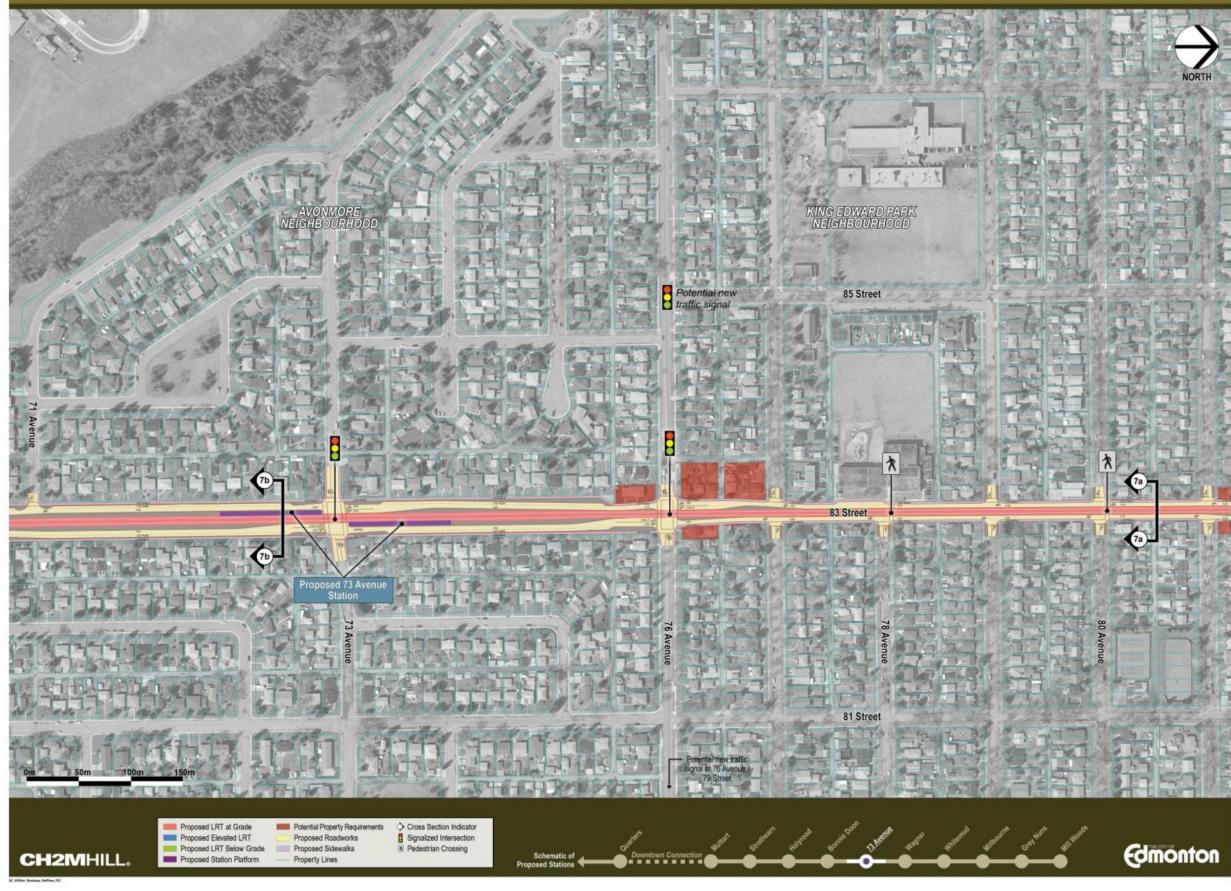


FIGURE 7: SOUTHEAST LRT – AVONMORE / KING EDWARD PARK

Information Session – November 2010

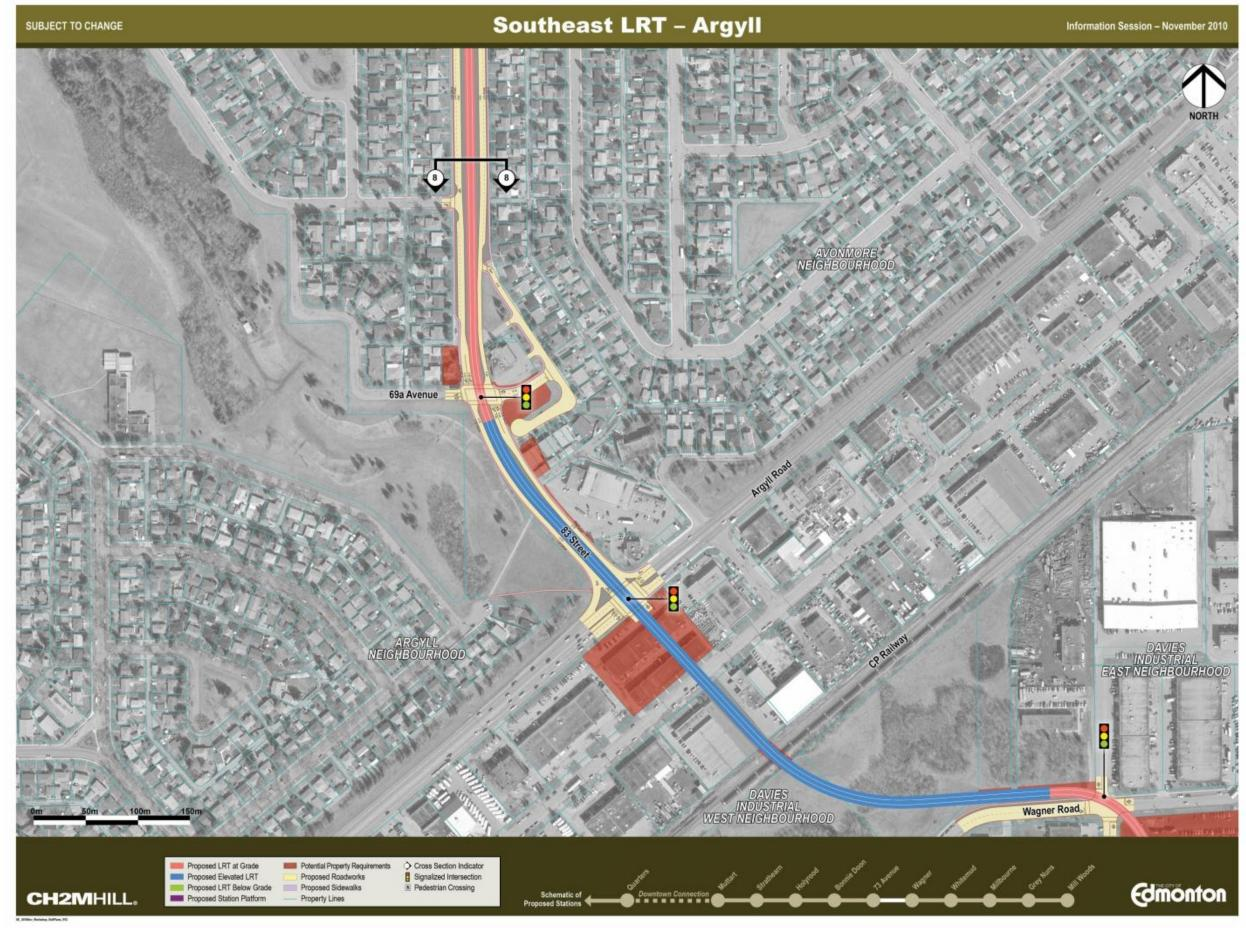


FIGURE 8: SOUTHEAST LRT – ARGYLL

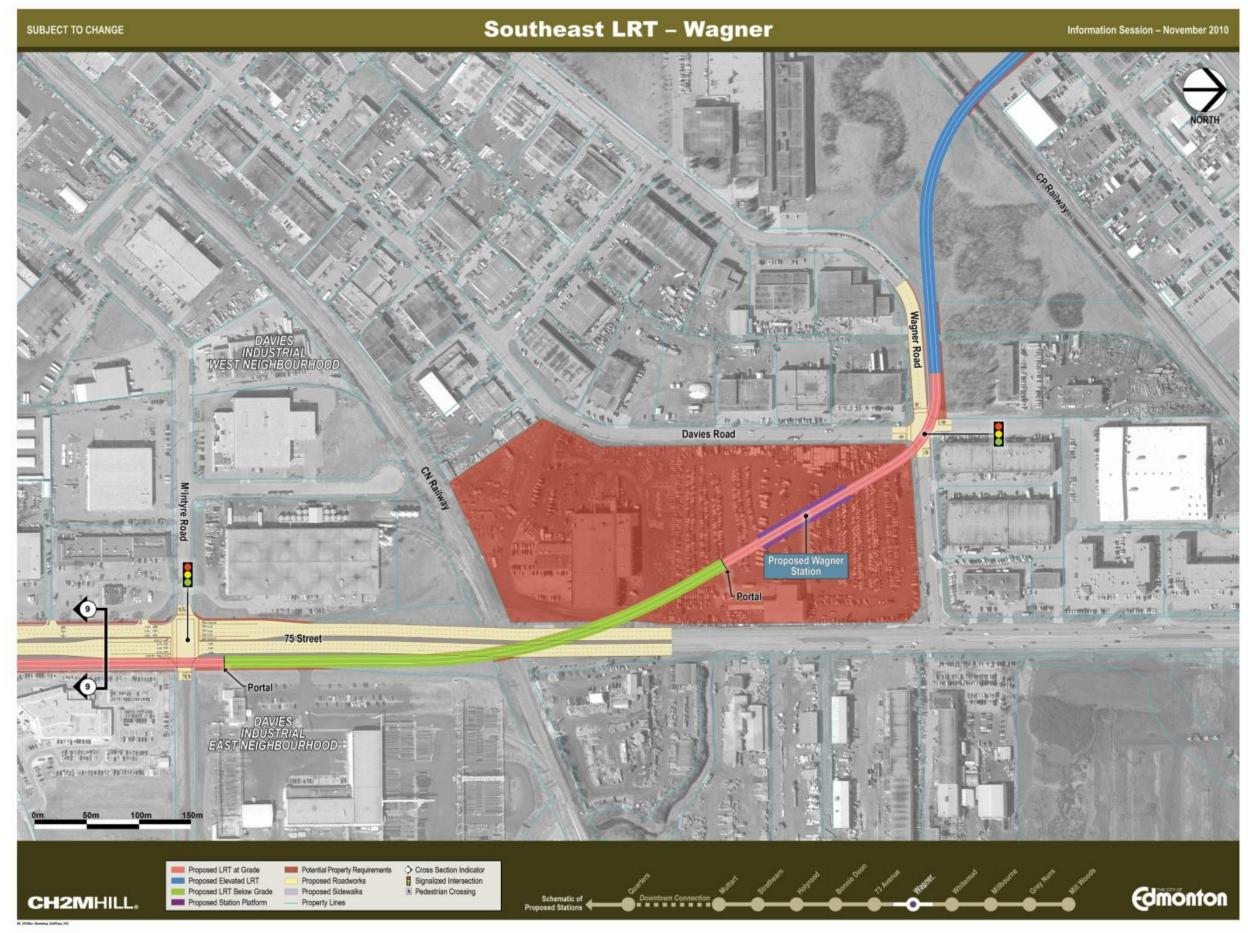


FIGURE 9: SOUTHEAST LRT – WAGNER

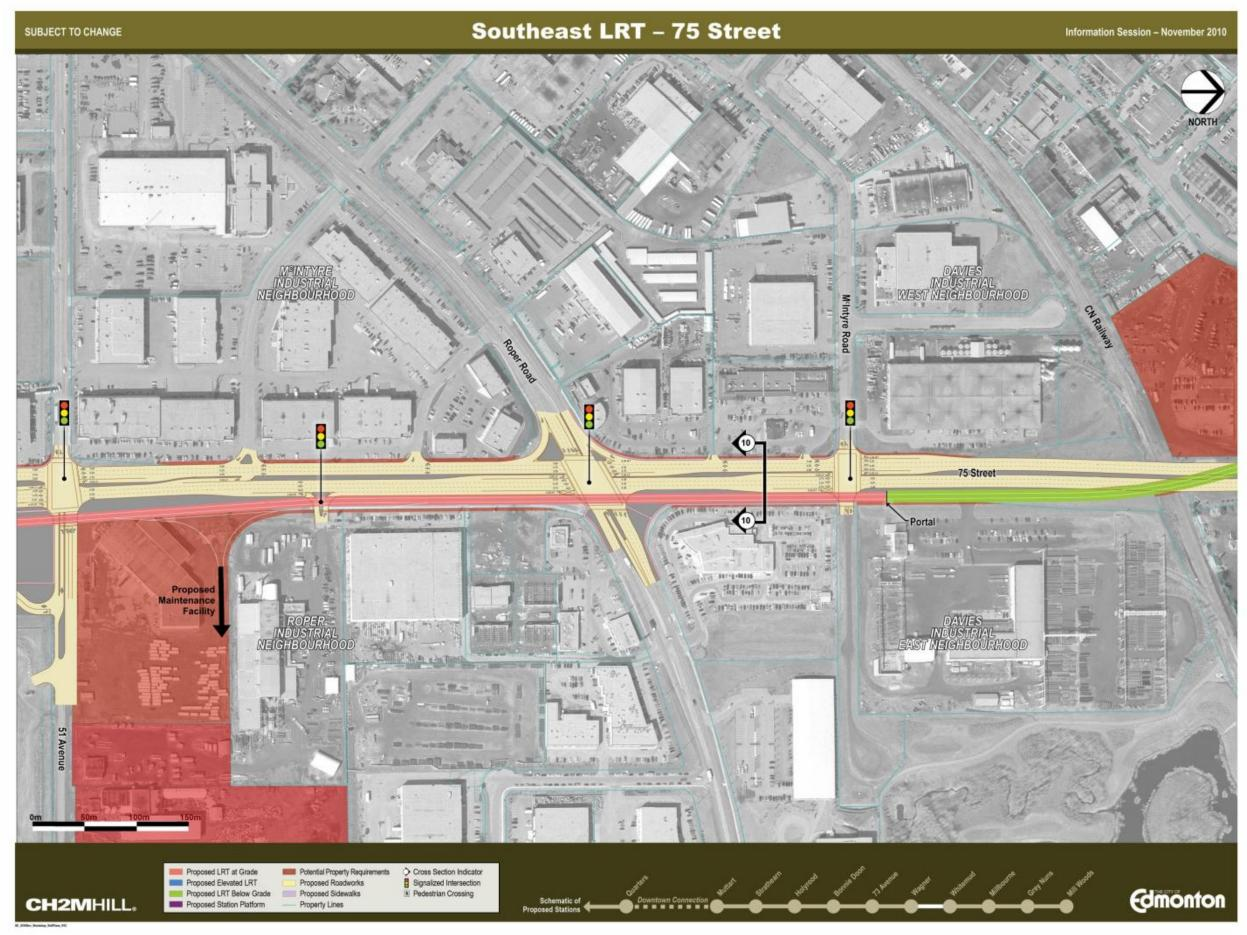


FIGURE 10: SOUTHEAST LRT – 75 STREET

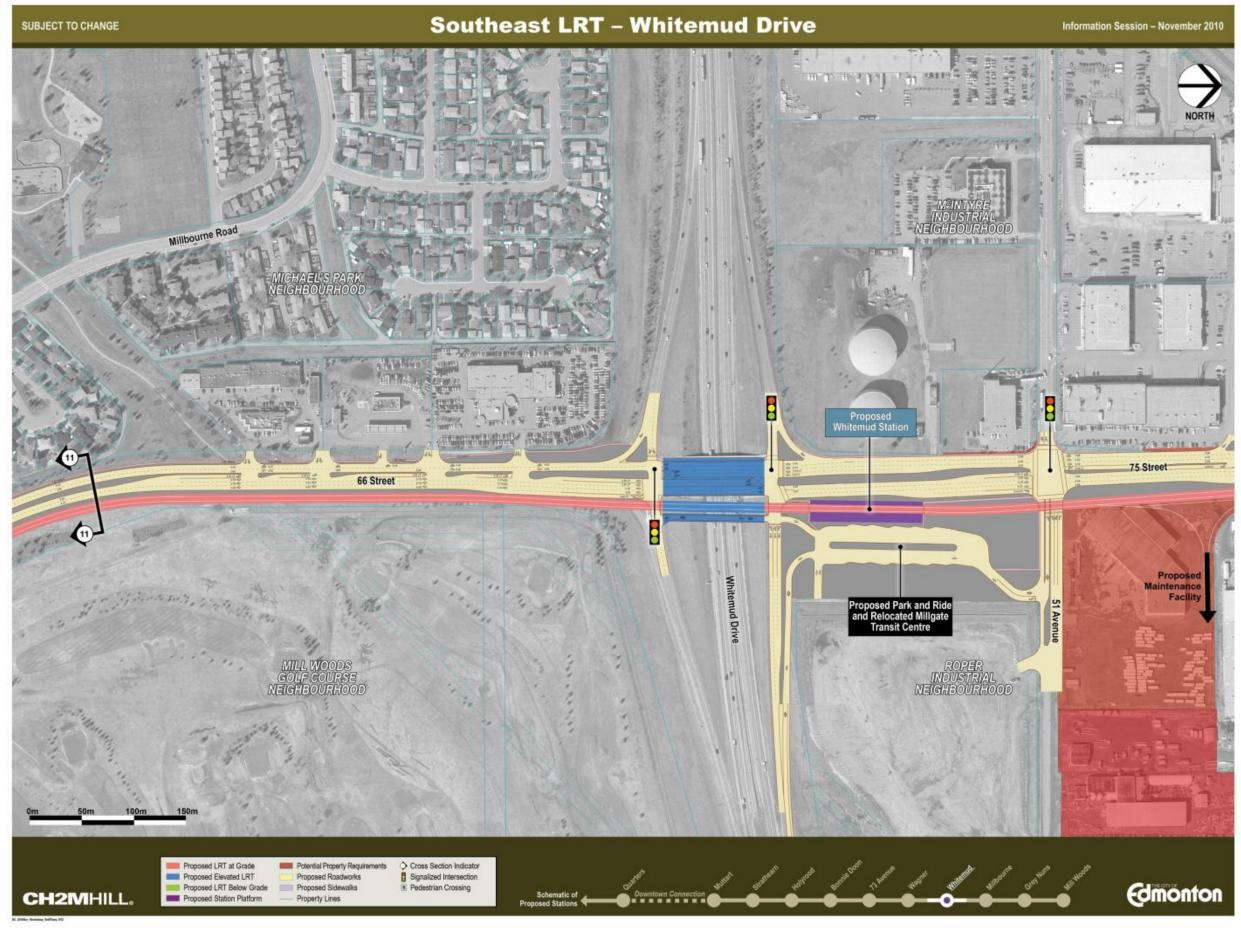


FIGURE 11: SOUTHEAST LRT – WHITEMUD DRIVE

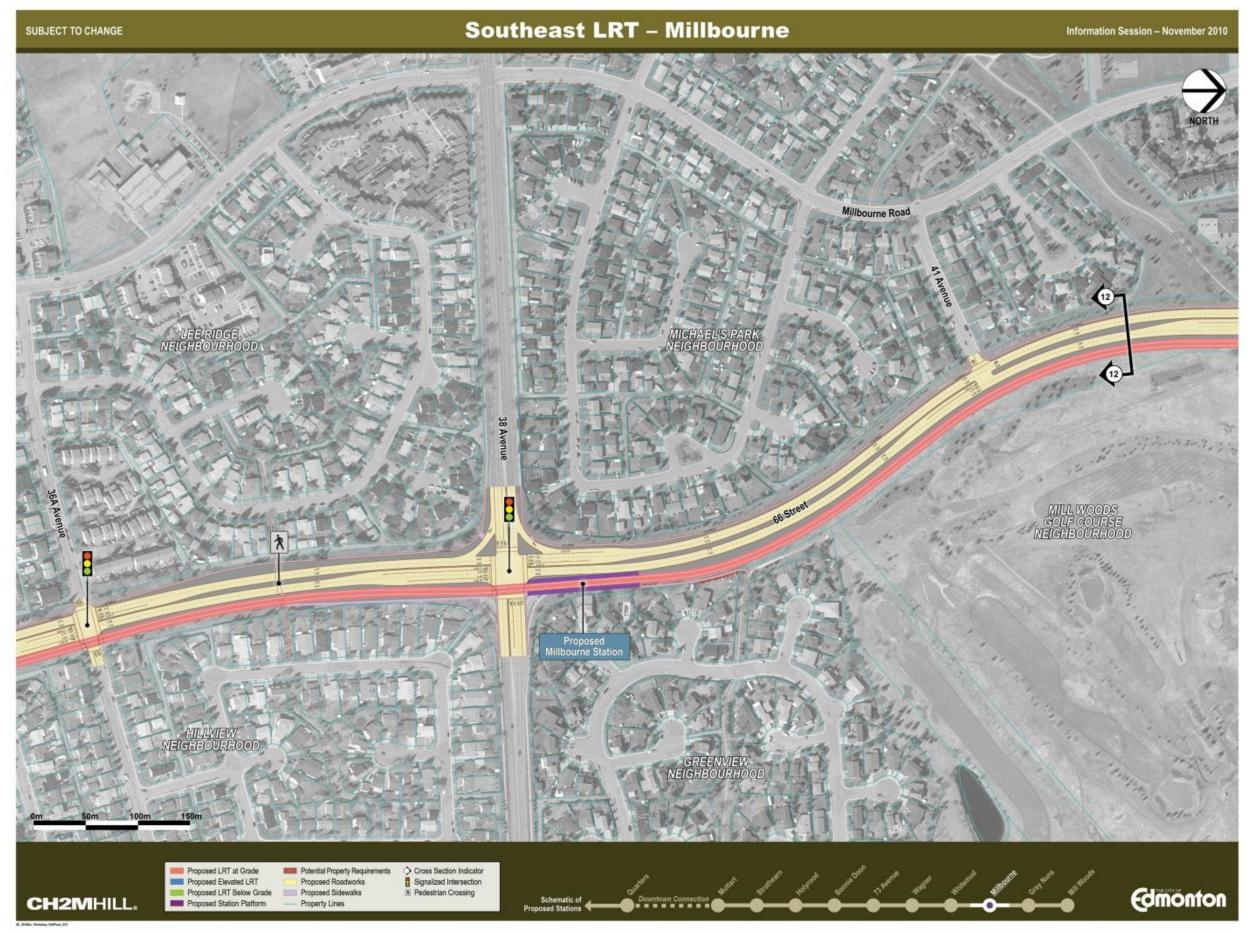


FIGURE 12: SOUTHEAST LRT – MILLBOURNE

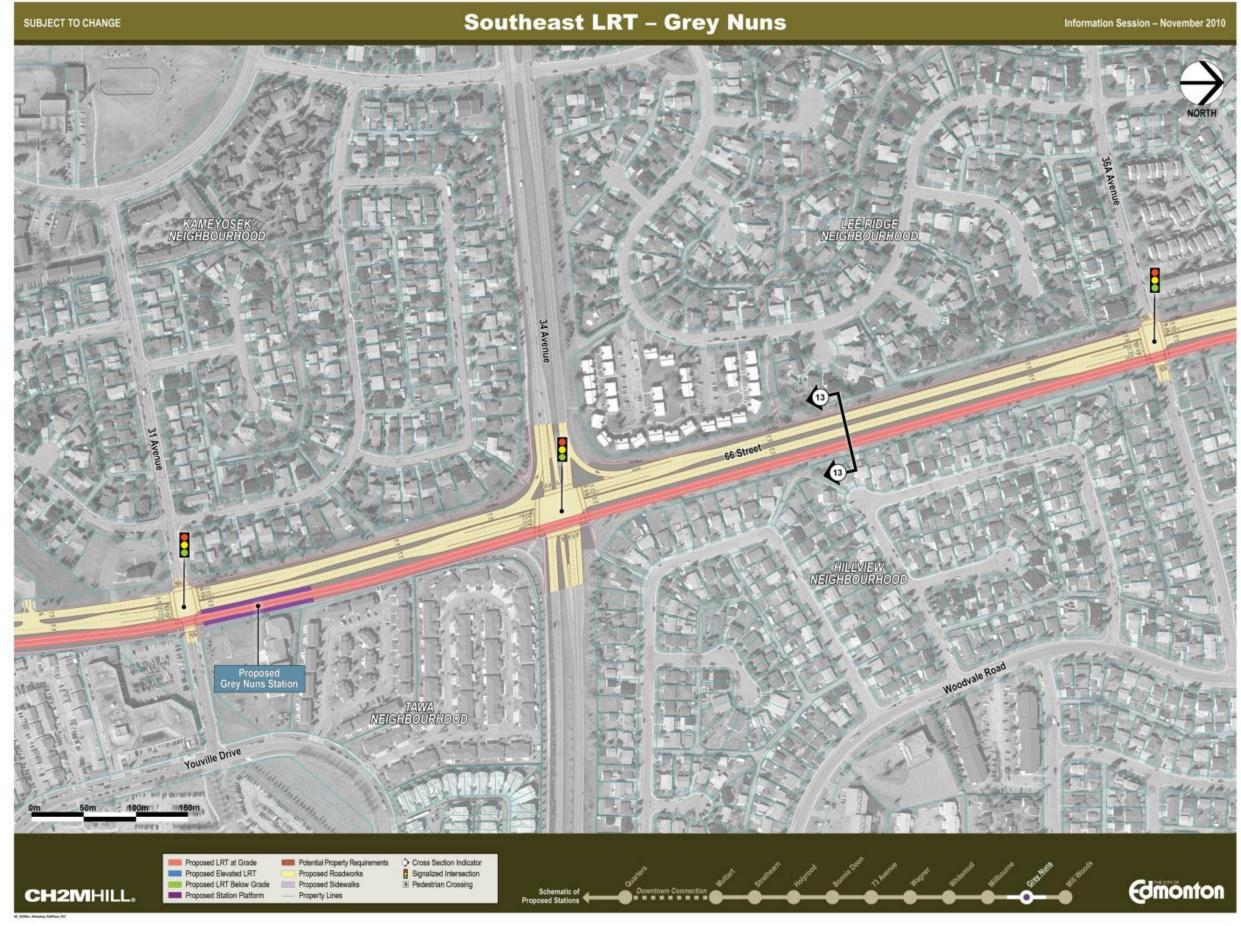


FIGURE 13: SOUTHEAST LRT – GREY NUNS

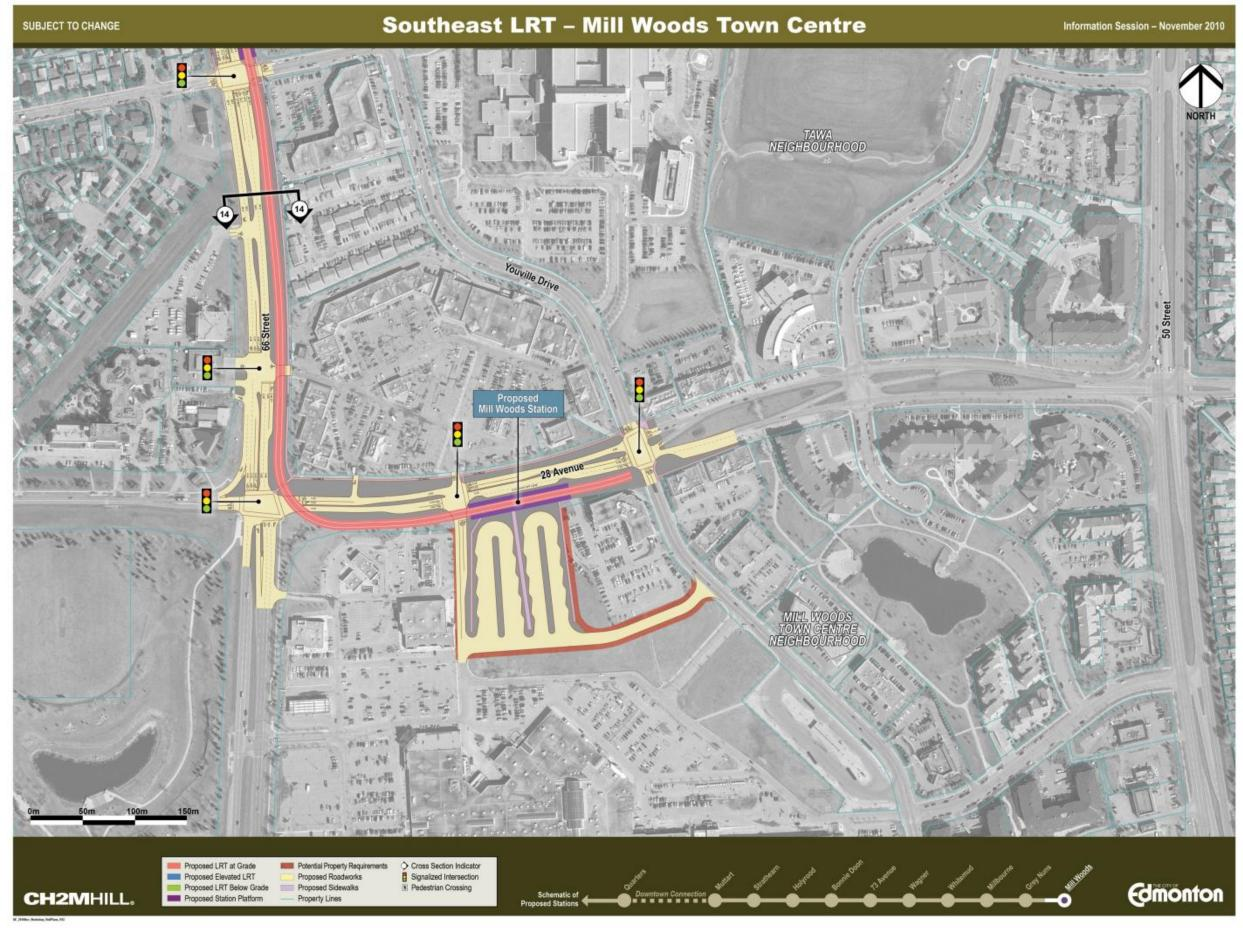


FIGURE 14: SOUTHEAST LRT – MILL WOODS TOWN CENTRE