WELCOME **Garneau Neighbourhood Renewal** Exploring Options

- Learn everything you can +
- + Ask questions of the project team
- + Share all your ideas







Concept Phase Engagement Schedule

November 2018 – April 2019

Building a Project Vision Together

May 2019 – **December 2019 – April 2020** November 2019 **March 2020** Community Exploring Exploring Feedback on Opportunities Options and Draft Design Trade-offs (final concept)

Learn more about this project: edmonton.ca/BuildingGarneau

WE ARE HERE





Since we launched Garneau's renewal, we have been busy collecting information from residents and other stakeholders to help us better understand Garneau:

+	Visioning survey [November/December 2018] –	+	Poj [Jun
	144 respondents		ap
+	Community Walk		100
	and Ideas Workshop [April 2019] – 44 participants	+	Me sta [Jan
+	Online engagement [June-August 2019] –		7 n
	56 comments		

Learn more about this project: edmonton.ca/BuildingGarneau



- p-up engagements ne-August 2019] –
- proximately **O people engaged**
- eetings with area
- akeholders
- nuary-August 2019] –

meetings

- Meetings with internal City +partners/projects, including:
 - + Residential Parking
 - Southside Bike Network +
 - + Community Traffic Management
 - Envision 109 Streetscape Vision +
 - Centre LRT Study + ...



Today's purpose


Based on all we have heard to date, we have prepared and are presenting some ideas for how infrastructure and open space could be improved and enhanced in your neighbourhood.

_et us know what you think!

Some ideas may be part of neighbourhood renewal, others require other sources of funding or for the community to lead certain initiatives (for example, park improvements).

New infrastructure will be in place for the next 30 to 50 years.

Let's get it right and think about the future!









What's next

- Input received during this event and the following online engagement (closes October 5th) will be used to develop more refined design options for the future of the neighbourhood.
- The more refined design options will be shared and discussed, and feedback will be invited in November 2019.
- + Watch for more details about the next event in the coming weeks.

Learn more about this project: edmonton.ca/BuildingGarneau

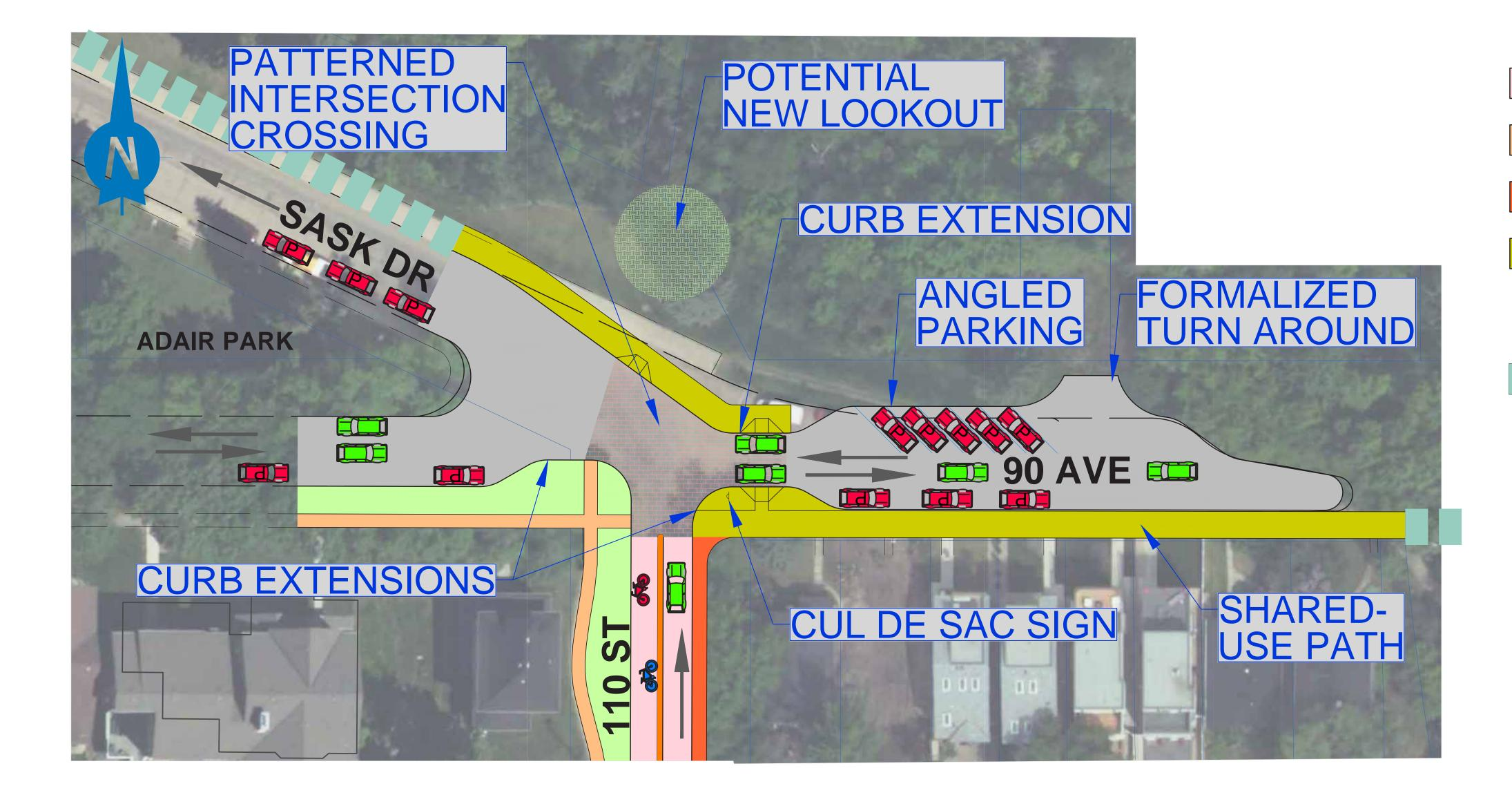




Edmonton



90 Avenue connection: opportunities for discussion



Learn more about this project: edmonton.ca/BuildingGarneau

LEGEND

SOUTHSIDE BIKE NETWORK NORTH/SOUTH CONNECTOR (110 STREET)

SIDEWALK

NEW SIDEWALK

NEW SHARED-USE PATH

NEW ONE-WAY ROAD

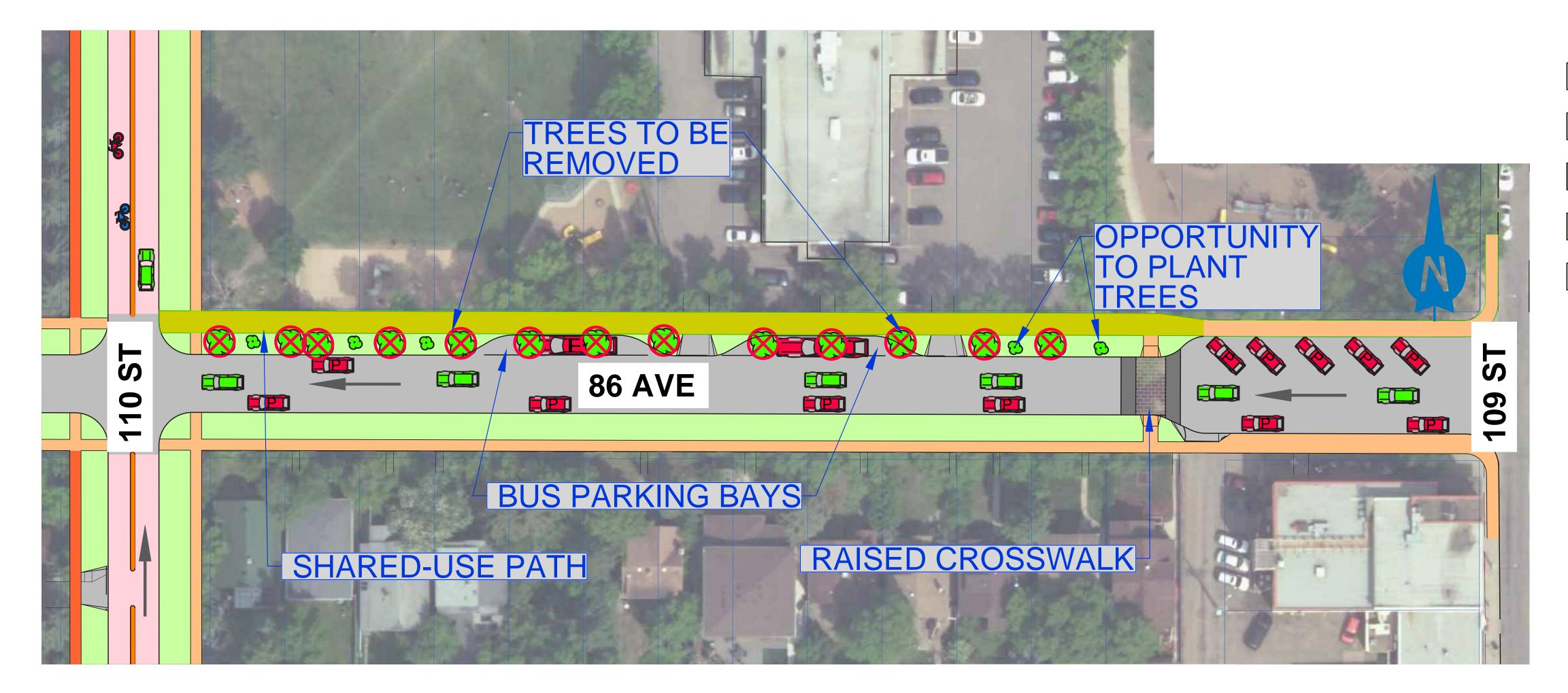
EXISTING TRAFFIC DIRECTION

EXISTING BIKE FACILITY LOCATIONS

Edmonton



Garneau School: opportunities for discussion

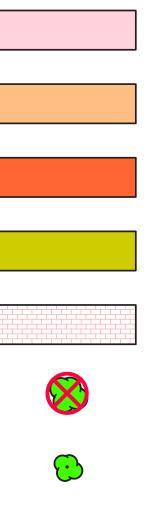


Learn more about this project: edmonton.ca/BuildingGarneau

<u>LEGEND</u>

SIDEWALK

NEW SIDEWALK



RAISED CROSSWALK

NEW SHARED-USE PATH

SOUTHSIDE BIKE NETWORK

NORTH/SOUTH CONNECTOR (110 STREET

REMOVE EXISTING TREES

NEW TREES

EXISTING TRAFFIC DIRECTION

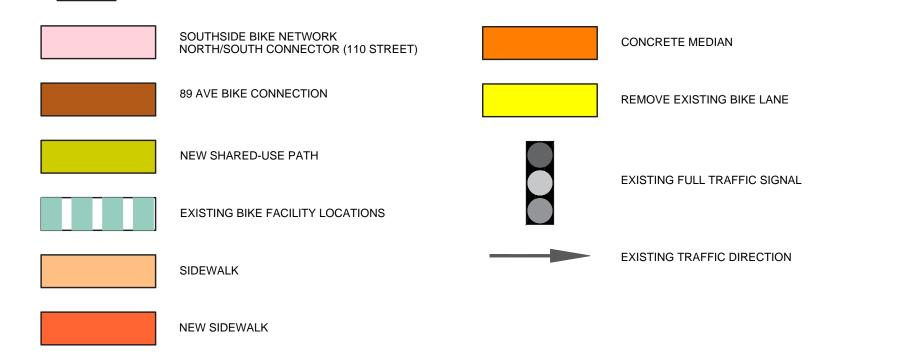
Edmonton

Garneau bike facilities 88 Avenue and 89 Avenue connections: opportunities for discussion





LEGEND





Types of bike facilities





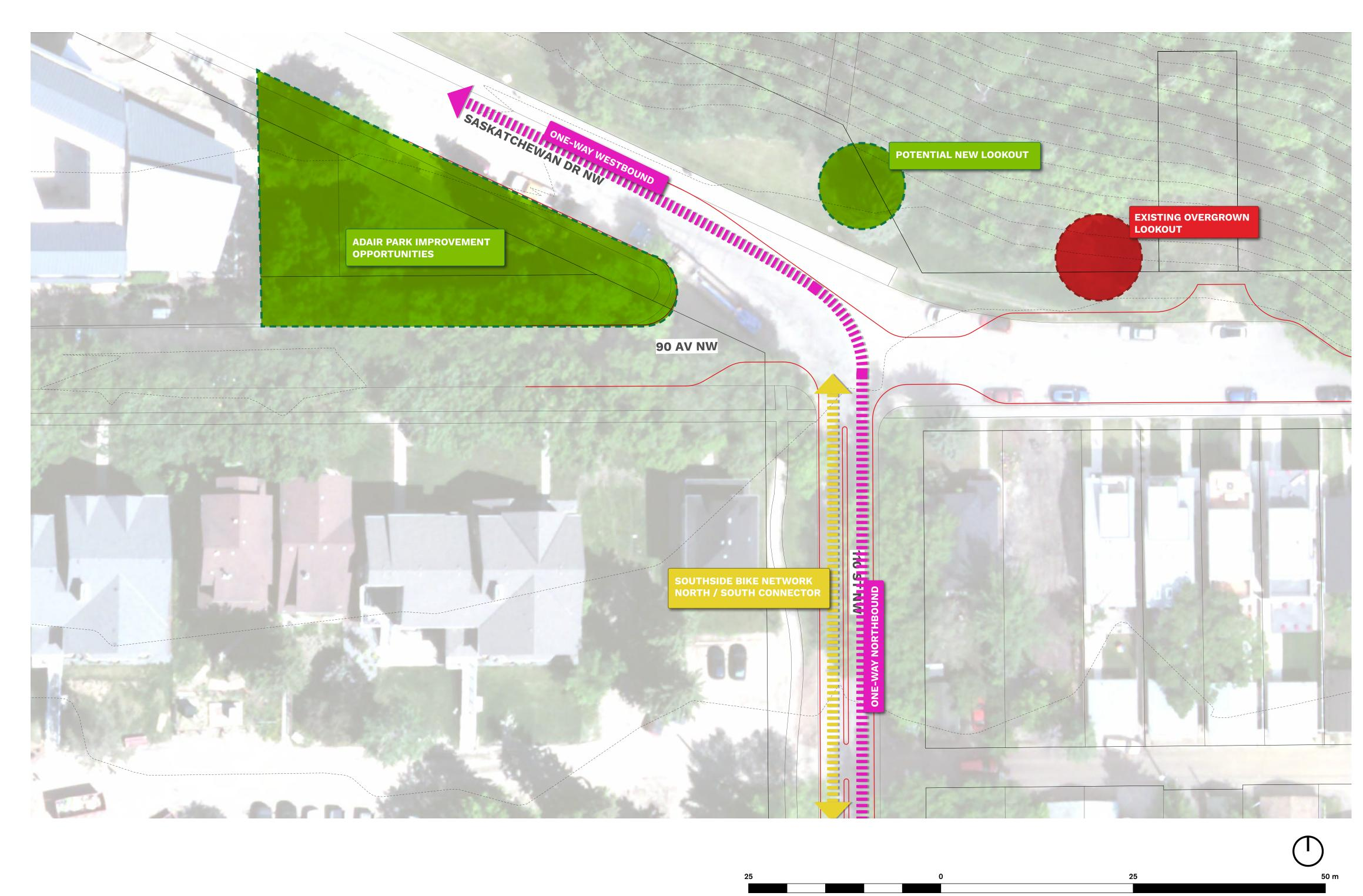












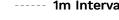
Learn more about this project: edmonton.ca/BuildingGarneau

EGEND

URBS & SIDEWALKS

Existing Curbs

Sidewalk





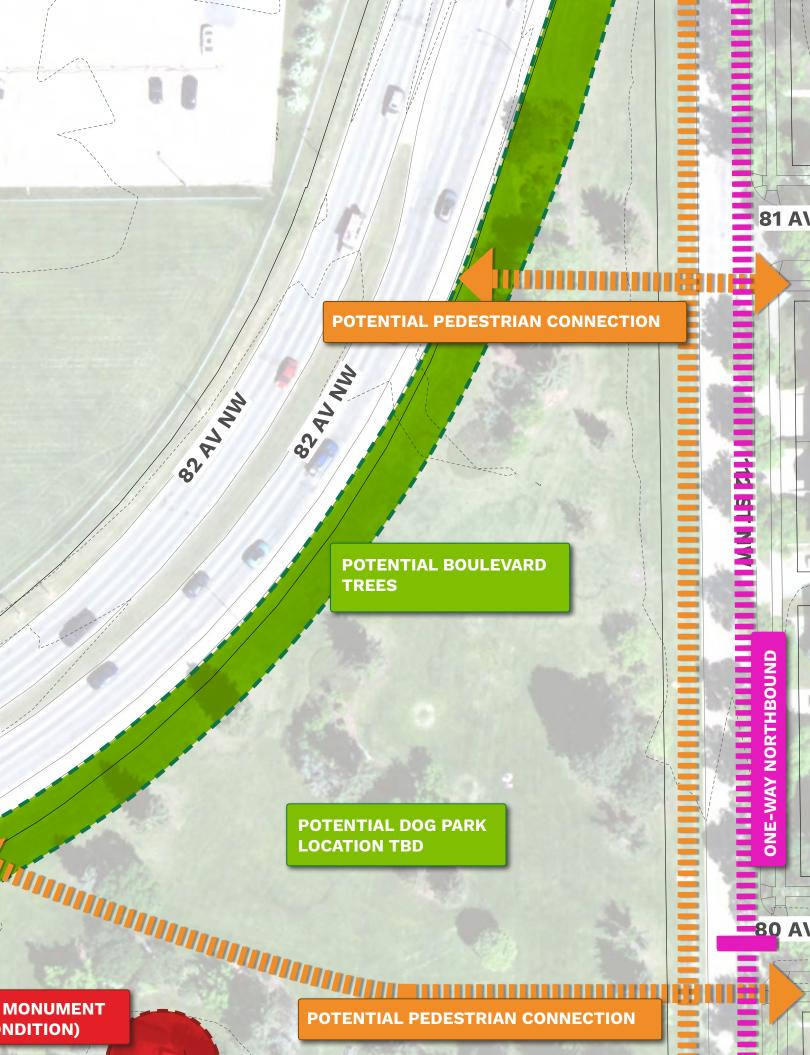
Braithwaite Park: existing conditions and opportunities



6

FEYDER

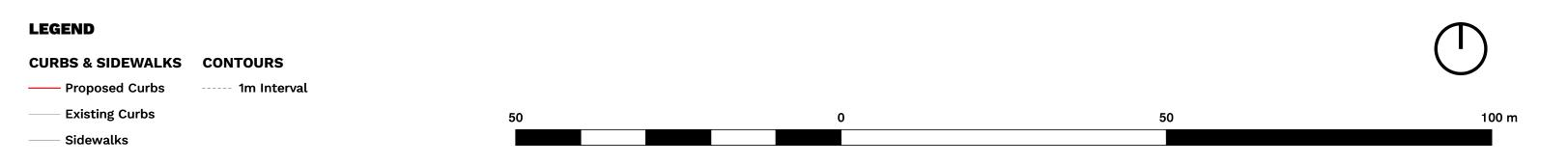




80 AV NW

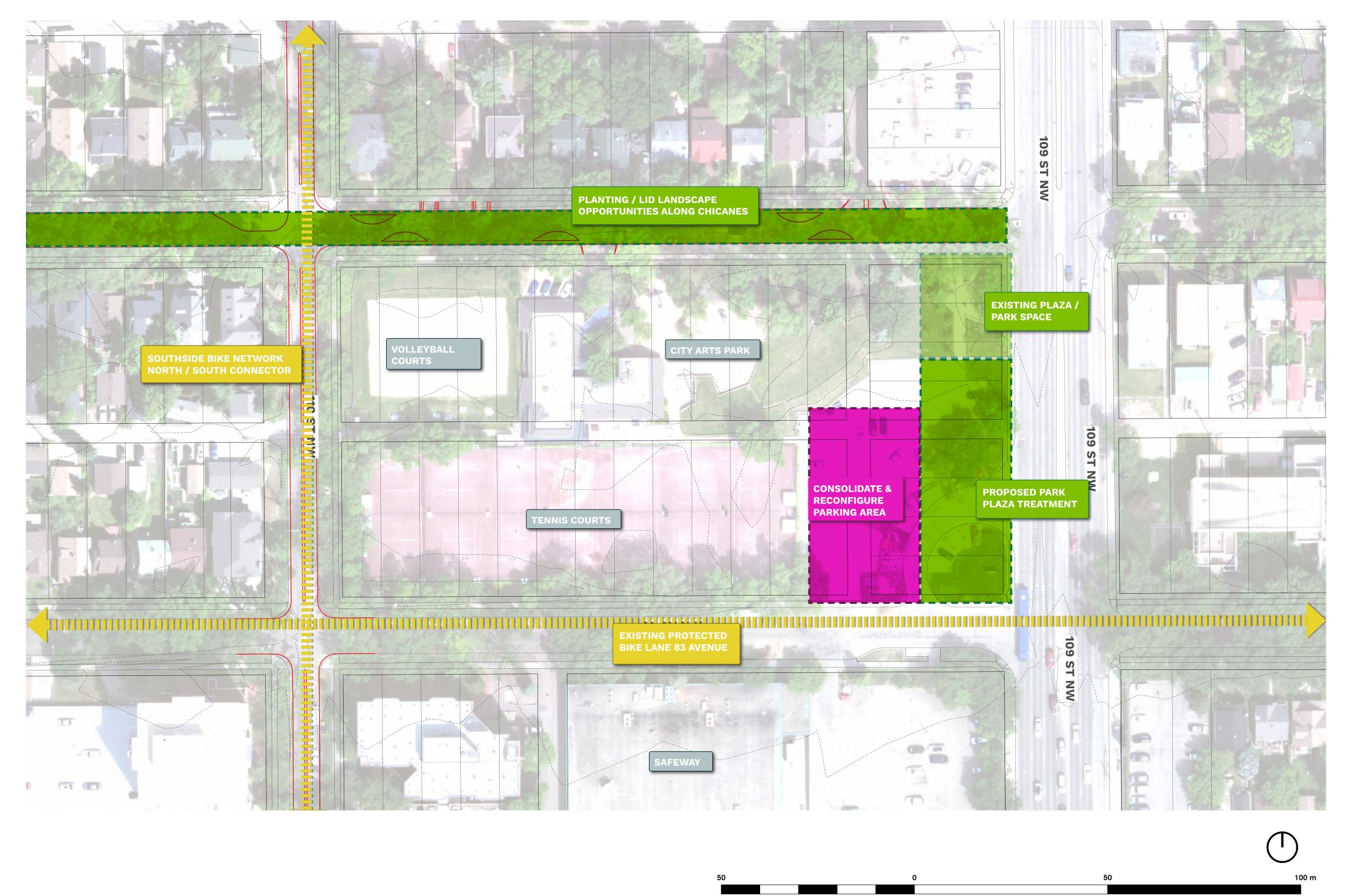


EXISTING MONUMENT (POOR CONDITION)





City Arts Centre Park: existing conditions and opportunities



Learn more about this project: edmonton.ca/BuildingGarneau



EGEND

CURBS & SIDEWALKS

CONTOUR

Proposed Curbs **Existing Curbs**

Sidewalks



Unnamed Park (107 Street/86 Avenue): existing conditions and opportunities



Learn more about this project: edmonton.ca/BuildingGarneau

LEGENI

 Proposed Curb **Existing Curbs**

Sidewalk

n Interv



Inventory of opportunities



Learn more about this project: edmonton.ca/BuildingGarneau

Garneau Opportunities For Discussion

Bicycle Connections

ID#	Location	Description
1	110 Street	Install protected "all ages" bike facility in conjunction with City south side bike grid
2	89 Avenue	Install protected all ages bike facility
3	88 Avenue	Remove bicycle connection
4	81 Avenue	Install protected all ages bike facility
5	80 Street	Install protected all ages bike facility

Improved Connections

ID#	Location	Description
6	Between 108A and 107 Streets Along Rail Corridor	Formalize informal path along rail corridor to back alley network near 109 Street
7	Between 108A & 109 Streets Along Alleyway	Enhanced alleyway connection in conjunction with proposed development at the north end of 108A Street
8	Rail Corridor	Long-term potential for bridge / gateway feature in conjunction with the potential High Line project. Enhances pedestrian connectivitiy for residences north of the rail corridor
9	Braithwaite Park	Connect desire lines through park to existing pedestrian connections
10	Braithwaite Park	Connect desire lines through park to existing pedestrian connections

90 Avenue Improvements

ID#	Location	Description
11	Saskatchewan Drive & 110 Street	Create viewpoint park at terminus of 110 Street
12	Saskatchewan Drive & 90 Avenue	Very wide intersection, with lots of drivers that try to find a connection through at the east end of 90 Avenue

Park Improvements

ID#	Location	Description
13	Braithwaite Park	Enhancements to park such as addition of dog park or community gardens, new pedestrian connections, etc.
14	Braithwaite Park	Improve or remove existing park feature / structure. Memorial structure here bordered by hedges, but it is in bad repair and appears to be a camp / litter spot
15	City Arts Centre Park	Enhancements to park in conjunction with removal and repurposing of bus turnaround
16	Unnamed "Wedge" Park	Reimagine and improve this currently under-utlized park with an unknown name at the edge of the rail corridor
17	Adair Park	Consider improvements to Adair Park at Saskatchewan Drive and 110 Street
18	83 Avenue & 111 Street	Consider potential to formalize community garden that is currently under private ownership

Developments

ID#	Location	Description
19	86 Avenue & 112 Street	Define streetscape upgrades that can be made in conjunction with proposed adjacent redevelopment
20	108A Street, adjacent to north & west alleys	Define streetscape and alley upgrades that can be made in conjunction with proposed adjacent redevelopment

Traffic

ID#	Location	Description
21	84 Avenue	Opportunity to enhance a portion, or all of 84 Avenue between 109 Street and 112 Street with redesigned chicanes and angled or parallel parking
22	81 Avenue & 111 Street	Wide intersection with opportunity to revise curbs or explore traffic calming
23	81 Avenue & 110 Street	Wide intersection with opportunity to revise curbs or

Tree Planting

ID#	Location	Description
24		Opportunity to plant missing trees if possible given curb and roadway alignments, and utilitites

109 Streetscape Design Vision Improvements

ID#	Туре	Description
b	Triangular Plaza Setback	triangular setback or small landscaped private or public park on commercially zoned street corners between 70-72 Avenue
b1	109 Street & Saskatchewan Drive Viewpoint	Add viewpoint / park at northern terminus of 109 St and Sask Drive intersection
b2	City Arts Centre Park Optimization	Remove bus turnaround and repurpose as additional park space to be added to City Arts Centre Park
b3	Tipton Park	Possible improvements to be determined by 109 Streetscape Project
b4	Joe Morris Park	Possible improvements to be determined by 109 Streetscape Project

Pedestrianized Alleys

osed Curb Extension

Short-Term

LEGEND

50	GARNEAU BOUNDARY				
Land	Land Use				
\otimes	Storage				
	Parking				
	Undeveloped or Vacant Land				
	Parks & Open Space				
	River Valley / Ravines				
	Rail Corridor				
Trees					
	DECIDUOUS				
	CONIFEROUS				

