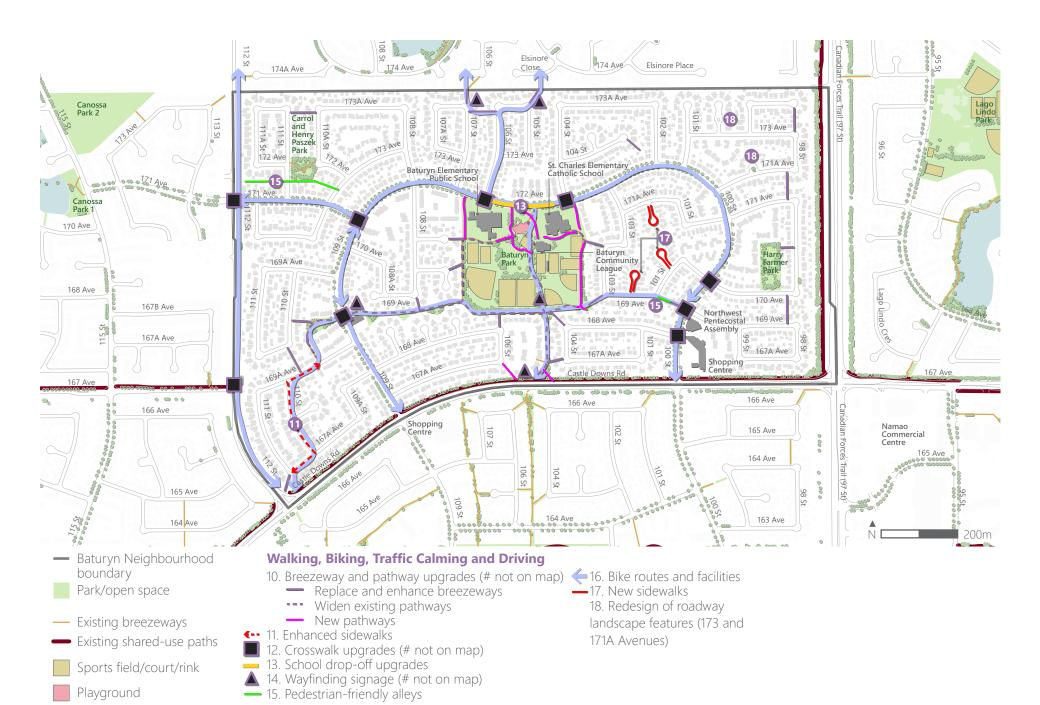
Baturyn Focus Areas | Walking, Biking, Traffic Calming and Driving



Baturyn Focus Areas | Walking, Biking, Traffic Calming and Driving | 10. Breezeway and pathway upgrades



Potential improvements





What we heard

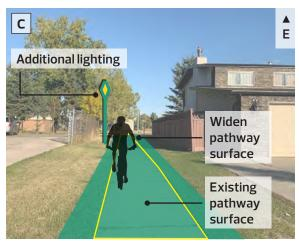
- + We heard that people who walk in Baturyn would appreciate wider pathways that increase connectivity, as well as lighting to make these pathways safer at night
- + We heard that Baturyn residents frequently enjoy traveling to surrounding communities, and would like increase connectedness between these neighbourhoods

Benefits

- Wider pathways make it easier for people who walk and bike to move around the neighbourhood
- Additional lighting would improve visibility for people who walk and bike after dark
- + New pathways would enhance accessibility and connectivity within the neighbourhood

Tradeoffs

+ Some grassed areas would need to be removed for wider pathways and new pathways



Baturyn Focus Areas | Walking, Biking, Traffic Calming and Driving | 11. Widen sidewalks

Curbside sidewalks in Baturyn are typically 1.25 m wide, as feasible, these would be widened to 1.5 m (not shown on the map). Separated sidewalks in the neighbourhood are typically 1.5 m wide, as feasible, these would be widened to 1.8 m (not shown on the map). The following map shows a segment of curbside sidewalk along a local residential road that may be widened to 1.8 m. This would help create a more enhanced walking connection from the neighbourhood pathway system to the Castle Downs Road shared-use path in the southwest.



What we heard

 We heard that people who walk in Baturyn would appreciate wider sidewalks that increase connectivity within Baturyn and to surrounding neighbourhoods

Benefit

 Wider sidewalks enhance accessibility for people of all ages and abilities and provide a more comfortable experience

Tradeoffs

- + Roadway width may have to be narrowed
- + Front yards may be impacted



Potential improvements



Baturyn Focus Areas | Walking, Biking, Traffic Calming and Driving | 12. Crosswalk upgrades

Key map



What we heard

 We heard that residents value safety when walking around the neighbourhood and to surrounding neighbourhoods, and would appreciate better sightlines at crossings

Potential improvements

Curb extensions



Benefits

- + Reduce the crossing distance for people walking
- + Improve visibility of people crossing to people driving
- Encourages slower vehicle speeds

Tradeoffs

 May result in loss of onstreet parking

Raised crosswalk



- Reduce the speed of vehicles
- + Improve the visibility of people walking
- + Easier for people crossing with wheelchairs, strollers or walkers as they don't have to go up and down curbs

Tradeoffs

- Possible risk of vehicles driving over the nearby sidewalk
- Vehicles braking may make noise
- Discomfort for transit passengers

Raised median



Benefits

- Breaks up the crossing distance and provides a place of refuge for people walking
- + Improve visibility of people walking to people driving
- + Encourages slower vehicle speeds

- May result in a reduction of on-street parking
- May affect vehicle turning movements

Baturyn Focus Areas | Walking, Biking, Traffic Calming and Driving | 13. School drop-off upgrades

Key map

171 Ave 172 Ave 172 Ave 97 St.

Existing conditions





What we heard

 We heard that morning and after school traffic can become congested due to the close proximity of the two elementary schools

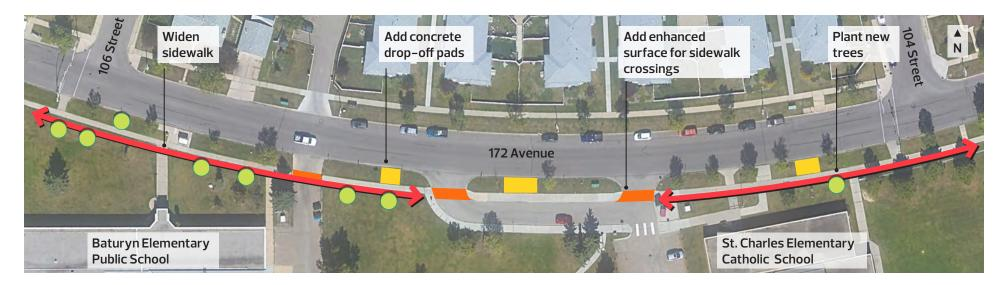
Benefits

- + A wider sidewalk would make it easier for people passing using wheelchairs, strollers, and walking side-by-side
- + School bus concrete drop-off pads would provide students with a hard surface to board and get off the bus from
- Enhanced surfaces for sidewalk crossings would increase the awareness of people who drive to the presence of people walking
- + New trees would add greenery and habitat/ecological benefit to the neighbourhood and provide shade to people walking in the summer

Tradeoffs

 Removal of grassed boulevard space for school bus concrete drop-off pads

Potential improvements



Baturyn Focus Areas | Walking, Biking, Traffic Calming and Driving | 14. Wayfinding signage

Key map of possible sign locations



Potential improvements

- + Add wayfinding signs at intersections of key pathways in Baturyn
- + Provide directions to destinations within and surrounding Baturyn



Potential destinations

- + Baturyn Park
- Castle Downs Road shared-use path
- + 167 Avenue shared-use path
- 97 Street shared-use path
- + Lorelei Park
- + Beaumaris Lake
- + Elsinore Chambery Park



What we heard

 We heard that residents enjoy walking to surrounding neighbourhoods and would appreciate enhanced connectivity

Benefits

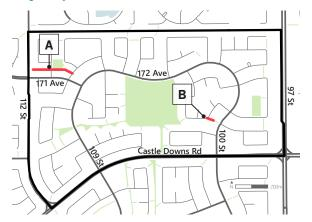
- + Provide directions to destination within and surrounding Baturyn
- Opportunity to increase potential awareness of connections between neighbourhoods and potential points of interest

Tradeoffs

+ Maintenance and upkeep of signage

Baturyn Focus Areas | Walking, Biking, Traffic Calming and Driving | 15. Pedestrian-friendly alleys

Key map



Potential improvements

- + Create alleys that are more safe for both people walking and people driving
- + Add sidewalks or shared road surfaces

Existing conditions





Example images



Alley with sidewalk



Shared alley for people walking, biking and driving

What we heard

- We heard that residents prefer wide paths for ease + of walking and biking comfortably
- + We heard that residents would appreciate better connections to areas outside of Baturyn, as well as the completion of missing sidewalk links

Benefits

- Enhance connections that are more safe for people who walk, bike and drive
- + Additional lighting would improve visibility for people walking when it is dark

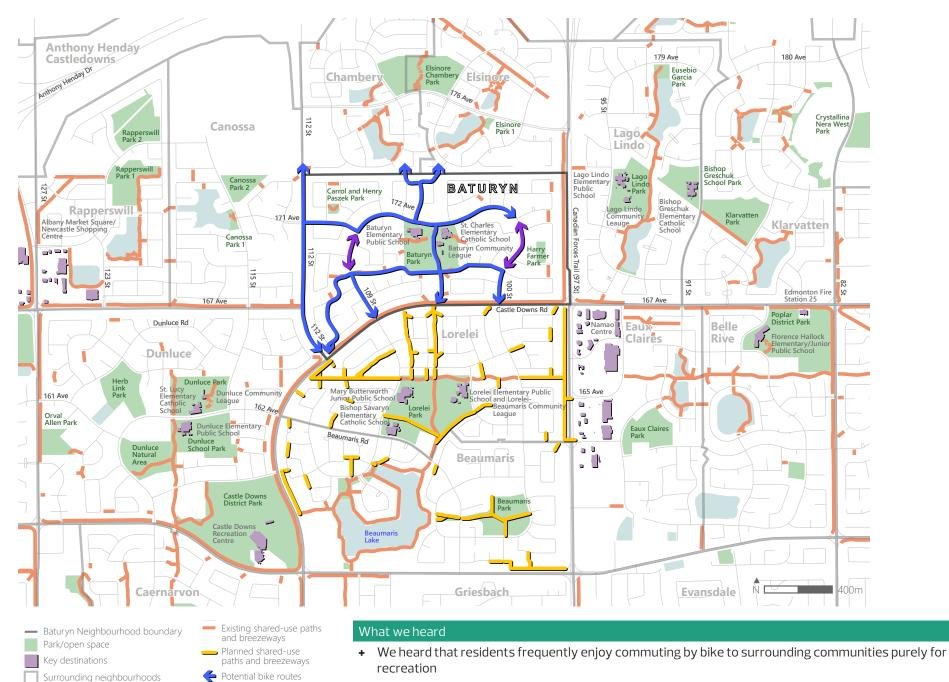
Tradeoffs

В

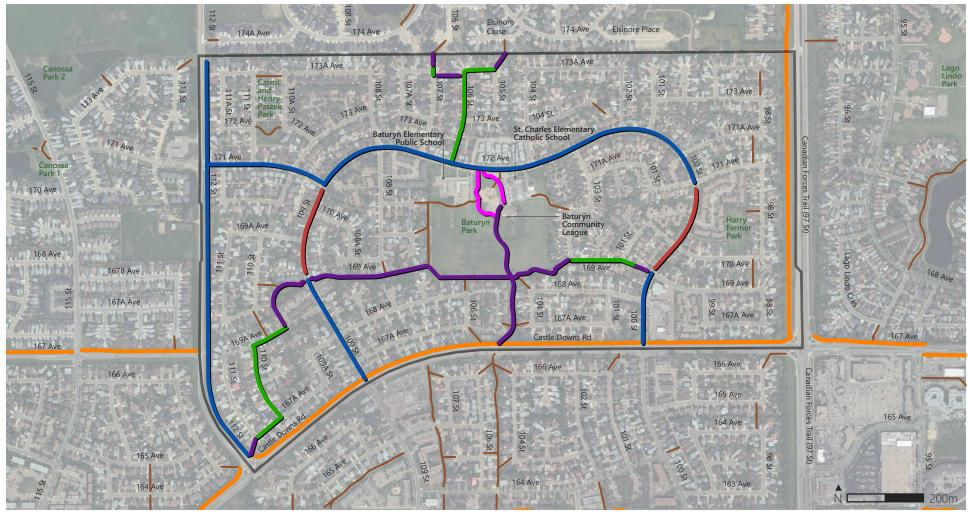
- + Providing dedicated spaces for people walking, biking and driving may result in narrower facilities for both
- + Snow clearing of an alley sidewalk would be the responsibility of the resident

Optional bike routes

Storm water ponds



- + We also heard that the lack of bike infrastructure in the neighbourhood makes this more challenging
- We heard that shared pathways were desirable for those who bike, but it was recognized that protected lanes would be safer



- Baturyn Neighbourhood boundary
- Existing breezeways
- Existing shared-use paths

Potential bike facilities

- Potentially widen existing breezeway/pathway to a shared-use path
- New shared-use path options (see focus area 1 Baturyn Park)
- Potential collector road bike facility
 Optional collector road bike facility
- Potentially add a shared road bike facility to local residential road

Potential bike facilities

Shared-use path



Shared road bike lane with traffic calming





Renefits

- + People who bike are separated from vehicle traffic
- + Existing traffic patterns typically maintained

Tradeoffs

- + People who walk and people who bike share the same space which can be a concern in high pedestrian areas
- + People who bike would have a road crossing at each intersection

Applicable locations

- Green spaces
- Collector roads

Benefits

- + Existing parking is maintained
- + Existing traffic patterns are maintained
- + Little to no impact to existing roadway function
- + Increased awareness for people driving and biking through signage and pavement markings
- + Connected to other bike facilities such as shared-use paths and bike lanes separated from vehicle traffic

Tradeoffs

- + People who bike and people who drive share the road by travelling in single file
- Shared residential roadways are maintained to a level snowpack once 5 cm of snowpack has formed

Applicable locations

+ Local roads

One-way raised bike lanes



One-way bike lane separated from vehicle traffic



Renefits

- + People walking, biking and driving would have their own separate spaces which promotes safety and comfort for all
- + Clear delineation of people who bike and people who walk
- Bike lanes are snow cleared to bare pavement within 48 hours of the end of a snowfall event
- + Facility is free from debris and water/ice collecting in gutter

Tradeoffs

+ May result in loss of parking or impacts to lawns on one side or both sides of the road depending on width of road

Applicable locations

+ Collector roads

Benefits

- + People walking, biking and driving would have their own separate spaces which promotes safety and comfort for all
- + Bike lanes are snow cleared to bare pavement within 48 hours of the end of a snowfall event
- + Median provides location for snow storage to split the size of the windrows

Tradeoffs

- + May result in loss of parking on one side or both sides of the road depending on width of street
- + People biking can be impacted by debris and water/ice collecting in the gutter

Applicable locations

+ Collector roads

Baturyn Focus Areas | Walking, Biking, Traffic Calming and Driving | 17. New sidewalks

Key map



Existing conditions





Potential improvements

+ Add new sidewalks to three cul-de-sac that do not have existing sidewalks

What we heard

- + We heard that missing sidewalk connections should be completed
- + We also heard that connectivity to surrounding neighbourhoods and businesses was important







- + New sidewalks enhance accessibility for people of all ages and abilities
- + Sidewalks provide a space separate from traffic which improves safety for people who walk





- + Nearby property owners would be responsible for clearing new sidewalks of snow and ice
- Reduced green space along the curb or potential road narrowing

Baturyn Focus Areas | Walking, Biking, Traffic Calming and Driving | 18. Redesign of roadway landscape features (173 Avenue)

What we heard

- + We heard that residents love to gather in the neighbourhood, and would appreciate additional greenery and plantings to beautify the area
- + We also heard that neighbours would like additional spaces to meet and connect at all times of the year

Option 1



Ranafita

+ No change

Tradeoffs

 Missed opportunity to re-imagine the roadway

Option 2



Benefit

+ New shape and plantings would add greenery and beauty to the neighbourhood

Tradeoffs

 Long-term maintenance responsibility for the City

Option 3



Benefits

- + Additional green space in front of nearby homes
- + Less pavement

- + Narrowed roadway and added lawn maintenance for the impacted residents
- Impacted resident would have longer driveways to maintain

Baturyn Focus Areas | Walking, Biking, Traffic Calming and Driving | 18. Redesign of roadway landscape features (171A Avenue)

What we heard

- + We heard that residents love to gather in the neighbourhood, and would appreciate additional greenery and plantings to beautify the area
- + We also heard that neighbours would like additional spaces to meet and connect at all times of the year

Option 1



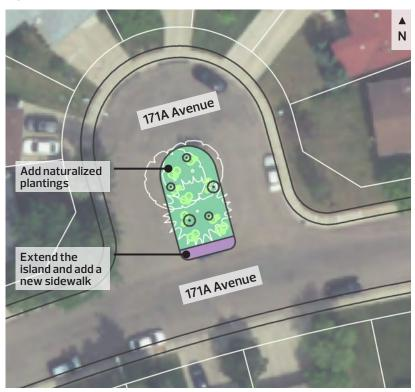
Renefits

+ No change

Tradeoffs

+ Missed opportunity to improve the entrance to 171A Avenue

Option 2



Benefits

- + New plantings would add greenery and beauty to the neighbourhood
- + New sidewalk shortens the crossing distance for people walking

- + Long-term maintenance responsibility for the City
- + Parking would be removed along the new sidewalk