



# **Garneau Neighbourhood Renewal**






# What is **Building Great Neighbourhoods?**

- Increase vibrancy and improve infrastructure in Edmonton's ÷ neighbourhoods, for example roadways and sidewalks
- Take a holistic approach to making changes beyond infrastructure + improvements
- Work in partnership with residents to focus on what they want to see +

Learn more about this project: edmonton.ca/**BuildingGarneau** 



The Building Great Neighbourhoods (BGN) initiative is designed to:





- (BGN) initiative.
- The program:
  - Renews and rebuilds roads, sidewalks and street lights in mature neighbourhoods
  - Can also improve other areas including intersection safety, pedestrian and bike connections, and parks and green spaces
- Renewal construction will begin in Garneau in 2021 and will be phased over two years. ÷.
- Planning is underway now to determine what will be built and involves +significant public engagement.
- Renewal is delivered in coordination with the City's Traffic Management Program and ÷ Southside Bike Network.



# What is Neighbourhood Renewal?

The Neighbourhood Renewal program is part of the Building Great Neighbourhoods





### Garneau Scope – Included

Infrastructure upgrades:

- Regrading and paving of local and + collector roads\*
- Sidewalks\*\*
- Standard street lights ÷
- New sidewalks, where missing ÷

\*Necessary utility work is coordinated prior to Renewal construction \*\*Subject to local improvement outcome

Learn more about this project: edmonton.ca/**BuildingGarneau** 

Other potential elements:

- Connections that help move people + (walk, bike, drive, transit)
- Improvements to green spaces/parks ÷ (trees, furniture, beautification)
- Mitigation for neighbourhood traffic issues ÷
- Decorative street lights\*\* +
- Coordination with other neighbourhood projects ÷
- Signal timing and crossings on arterials +





### Garneau Scope – NOT Included

Infrastructure upgrades:

- Arterial roads: 109 Street, 112 Street, 82 Avenue, 87 Avenue + Addressed under a separate program
- Alleys
  - Addressed under a new separate Alley Renewal Program
  - No date has been set for Garneau
- LRT ÷
- Development/redevelopment on non City-owned land +
- Maintenance issues (snow clearing / lawn mowing / waste services) +

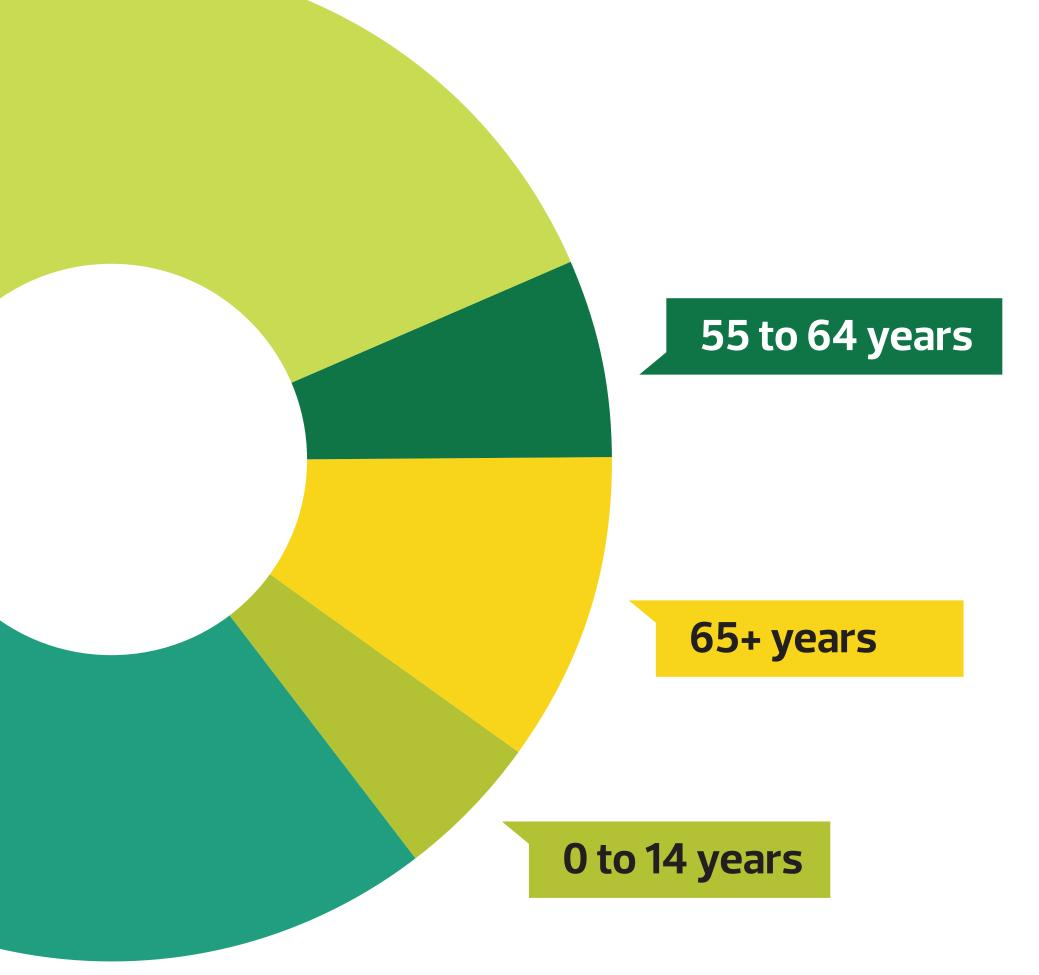






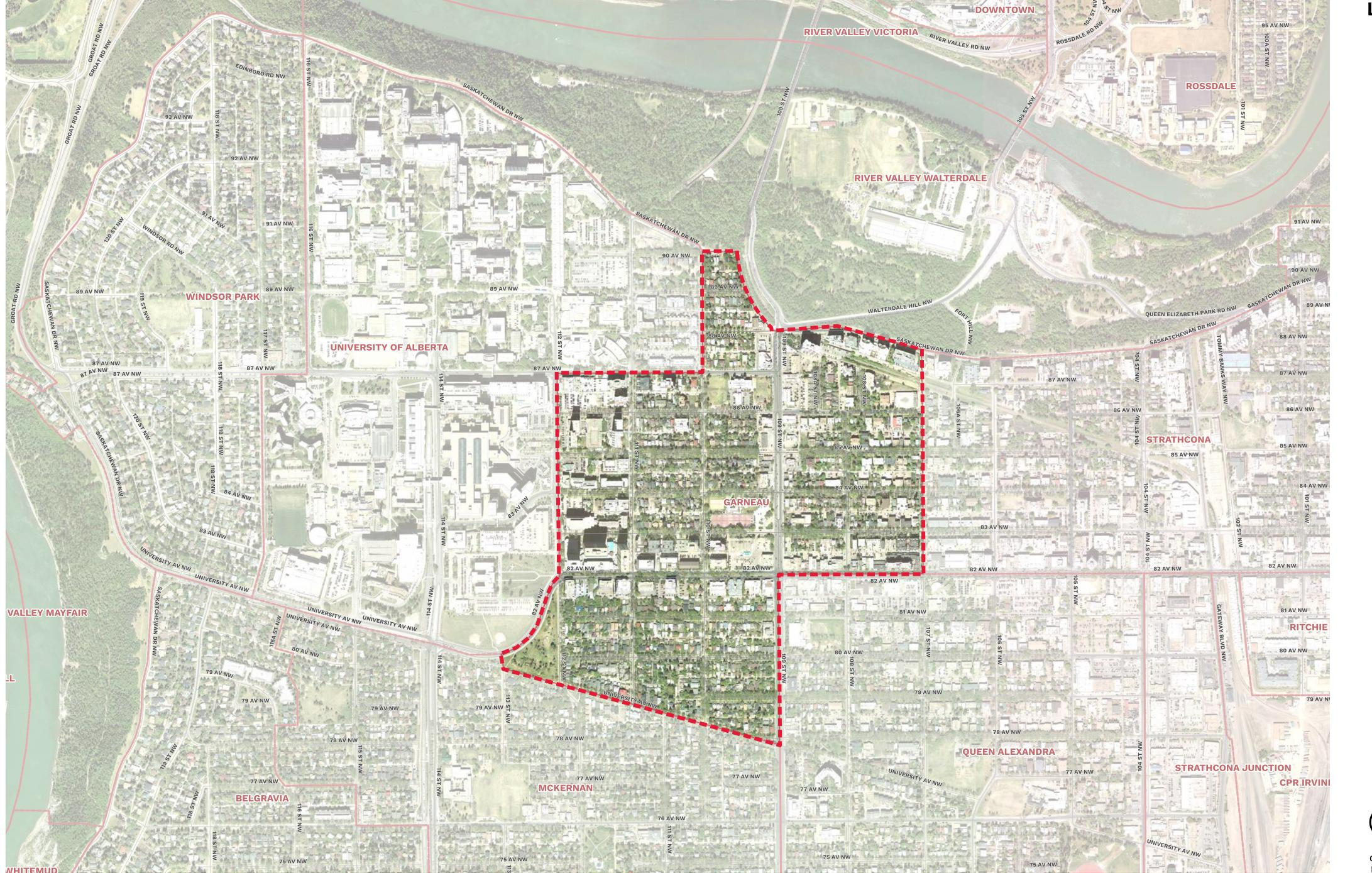
15 to 24 years

### Garneau Age Distribution: 2016 Census





### Garneau: Context



Learn more about this project: edmonton.ca/BuildingGarneau

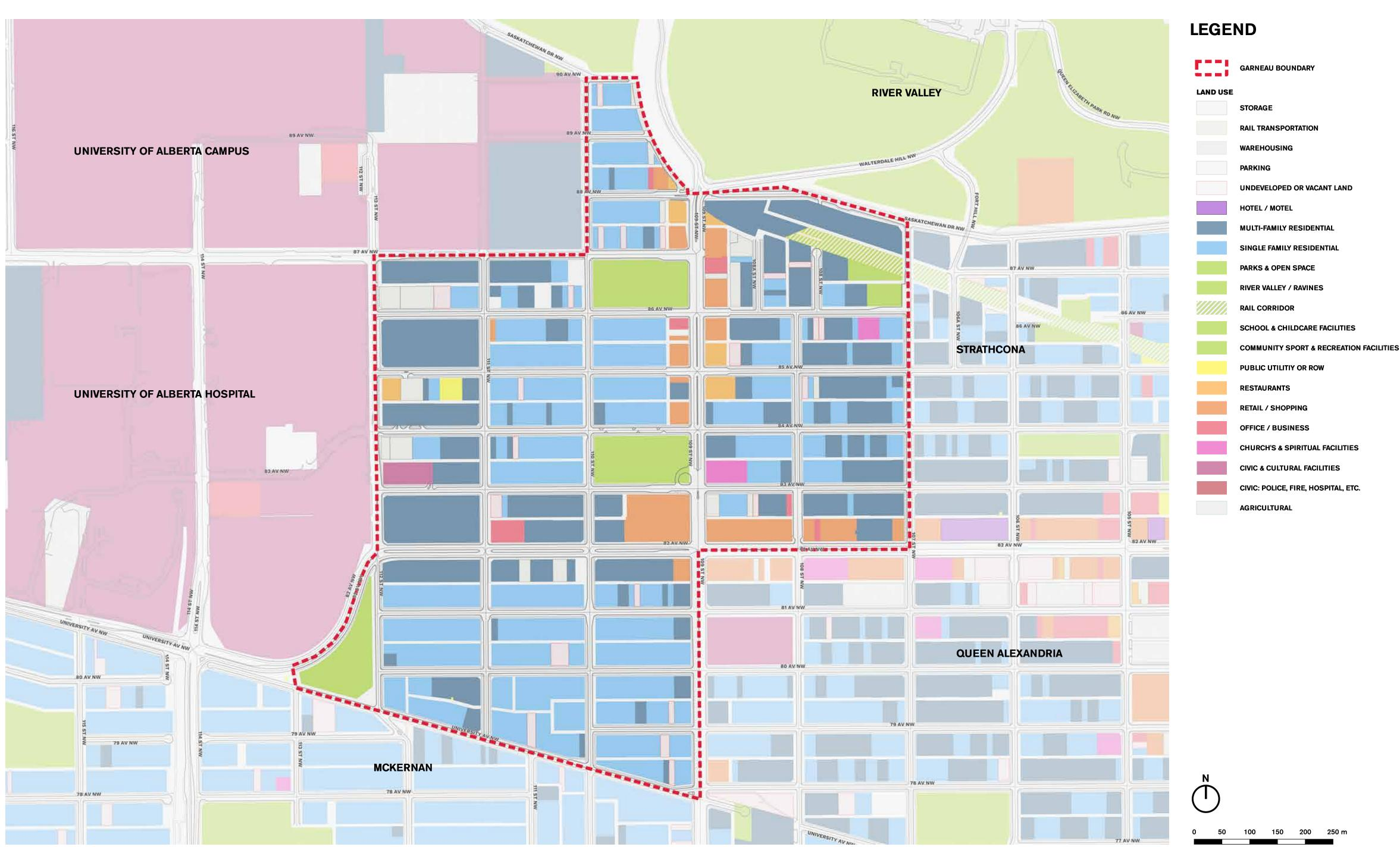
### LEGEND

GARNEAU BOUNDARY



Edmonton

### Garneau: Land Use



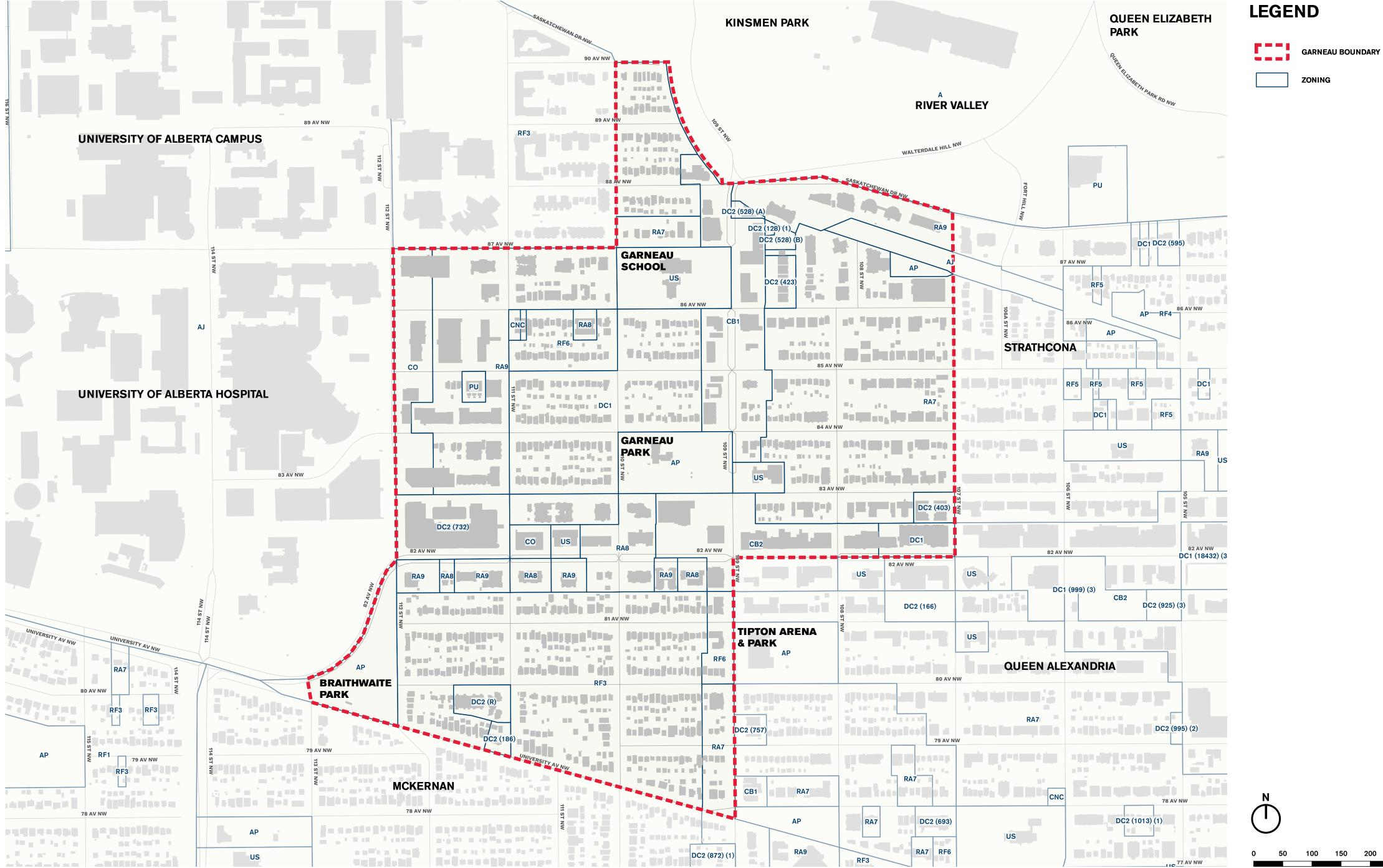
Learn more about this project: edmonton.ca/BuildingGarneau





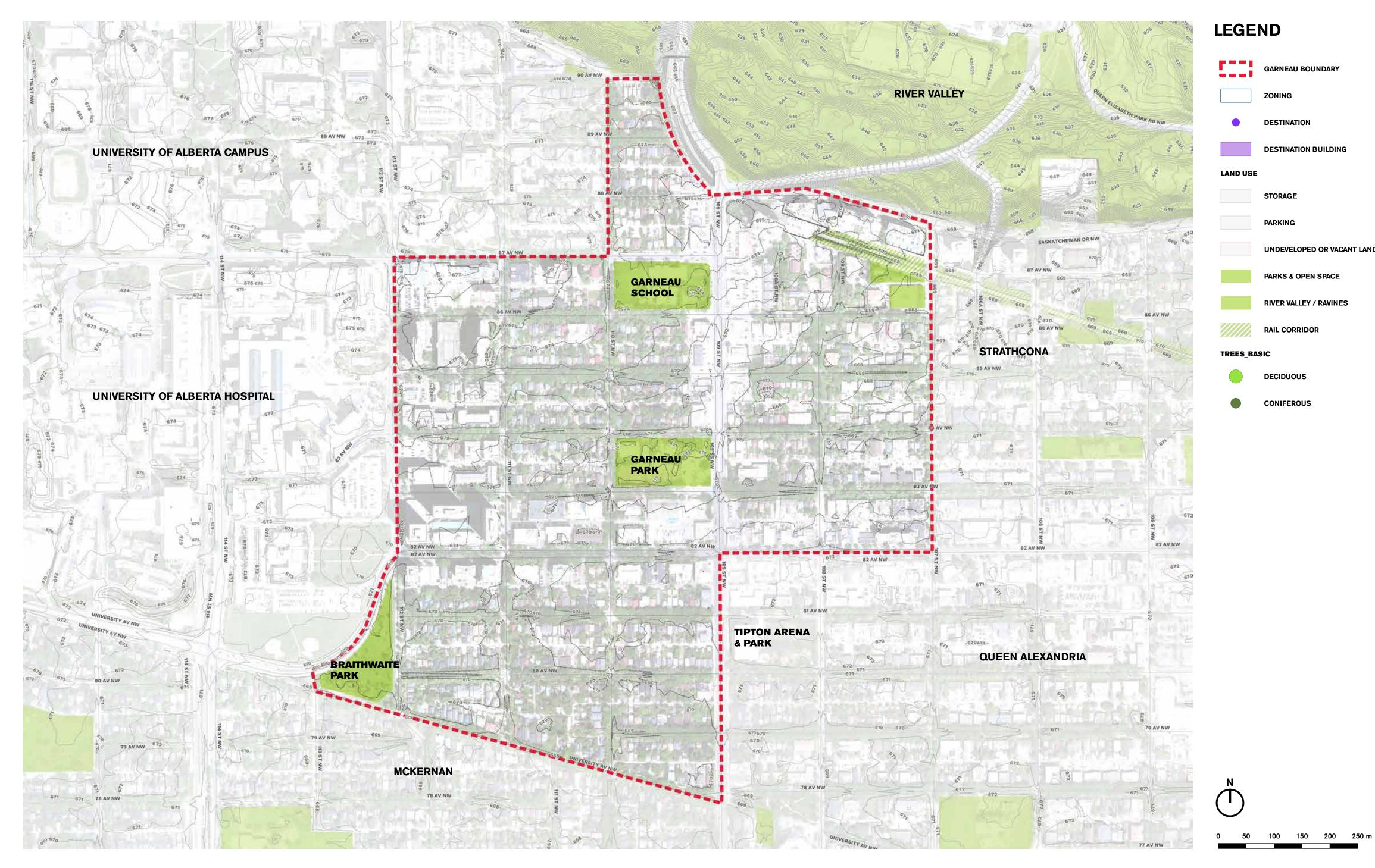
Edmonton

### Garneau: Existing Zoning





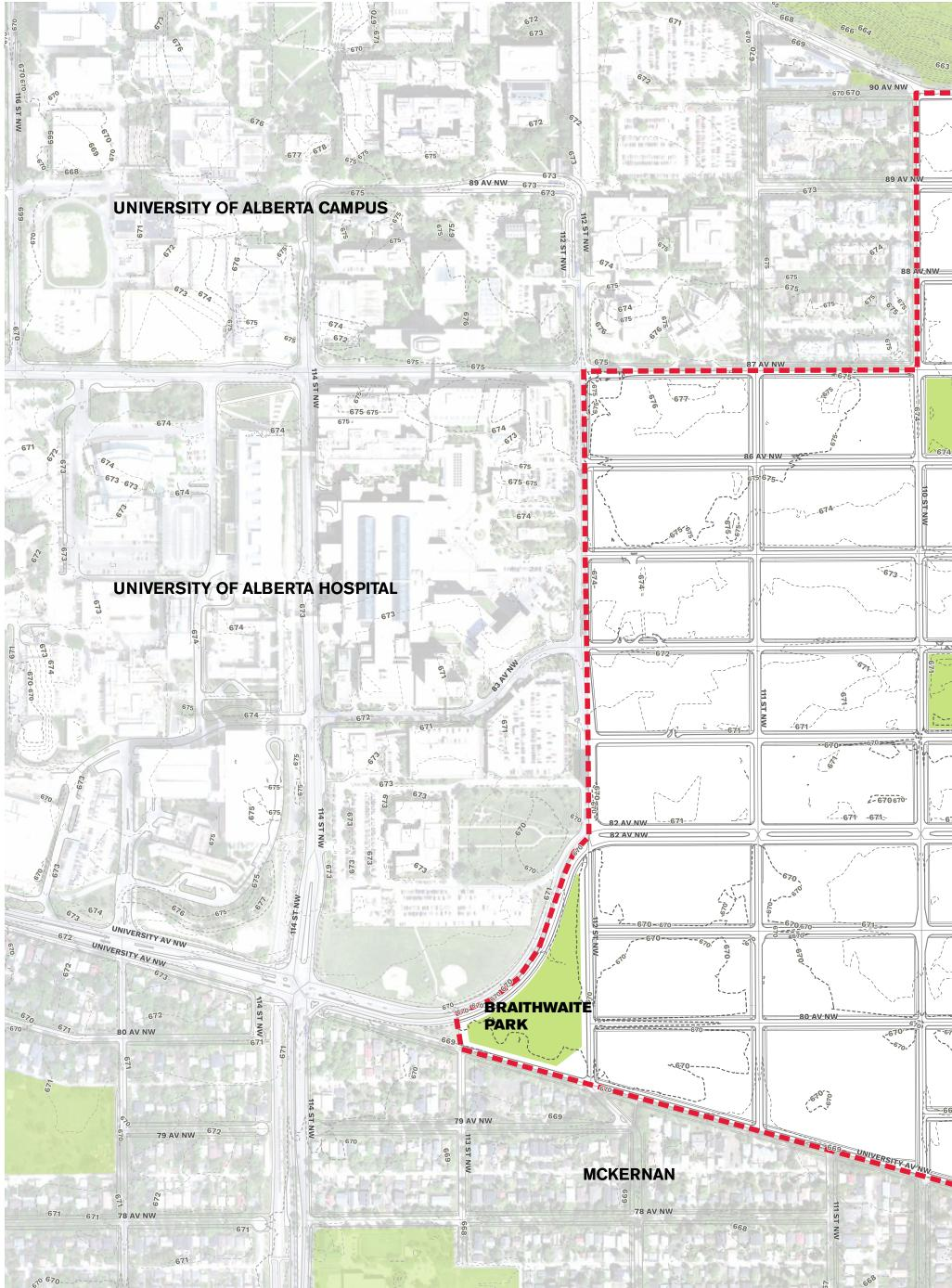
### Garneau: Existing Parks and Open Spaces



Learn more about this project: edmonton.ca/BuildingGarneau

Edmonton

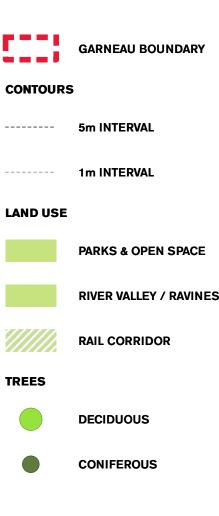
### Garneau: Existing Topography




Learn more about this project: edmonton.ca/BuildingGarneau

500 GA9 539 655 655 655 655 655 655 655 655 655 65		634 635 636 RIVER 1	624 625 625		674 675 675 674 675 674 675 675
656 656 674	645 653 652 648 6 <sup>57</sup> <sup>65</sup> 8 6 <sup>57</sup> 65	65 <sup>A</sup>	632 636 630 631 640 644 644 644 644	35 637 640 649 651 650	648 645 550 540 540 540
GARNEAU SCHOOL	676 676 674 008 SST 677		668 668 87 A	655 8 65 <sup>3</sup> 655 65 <sup>3</sup> SASKATCHEWAN DR NW 669 668 669 668	658 669 670-
		669 668 668	669 669 8 ST N		86 AV NW 670 659
GARNEAU PARK	669 (SEC		6 AV NW 677		A SERVICE
671- 82-AV-NW		672 82 AV NW		671	672 672
	S BIAVN TIPTON ARENA & PARK	672	671 672 670670- CUEEN ALE		672
670 670 1 670	670670 670	672 671 671 671 671 670 670		671	79 AV NW
	6704 78 AV N 669 669		671 671 671	671	674.


### LEGEND







- + for the future neighbourhood.
- from May to October 2019.
- Watch your mailbox and online for details about our ÷



### Input received during the Visioning Survey, Community Walk and the **Ideas Workshop** will be used to develop design options

Design options will be shared and discussed and input will be invited during Step 2 Engagement: Options and Trade-offs

public engagement event and online survey in Fall 2019.



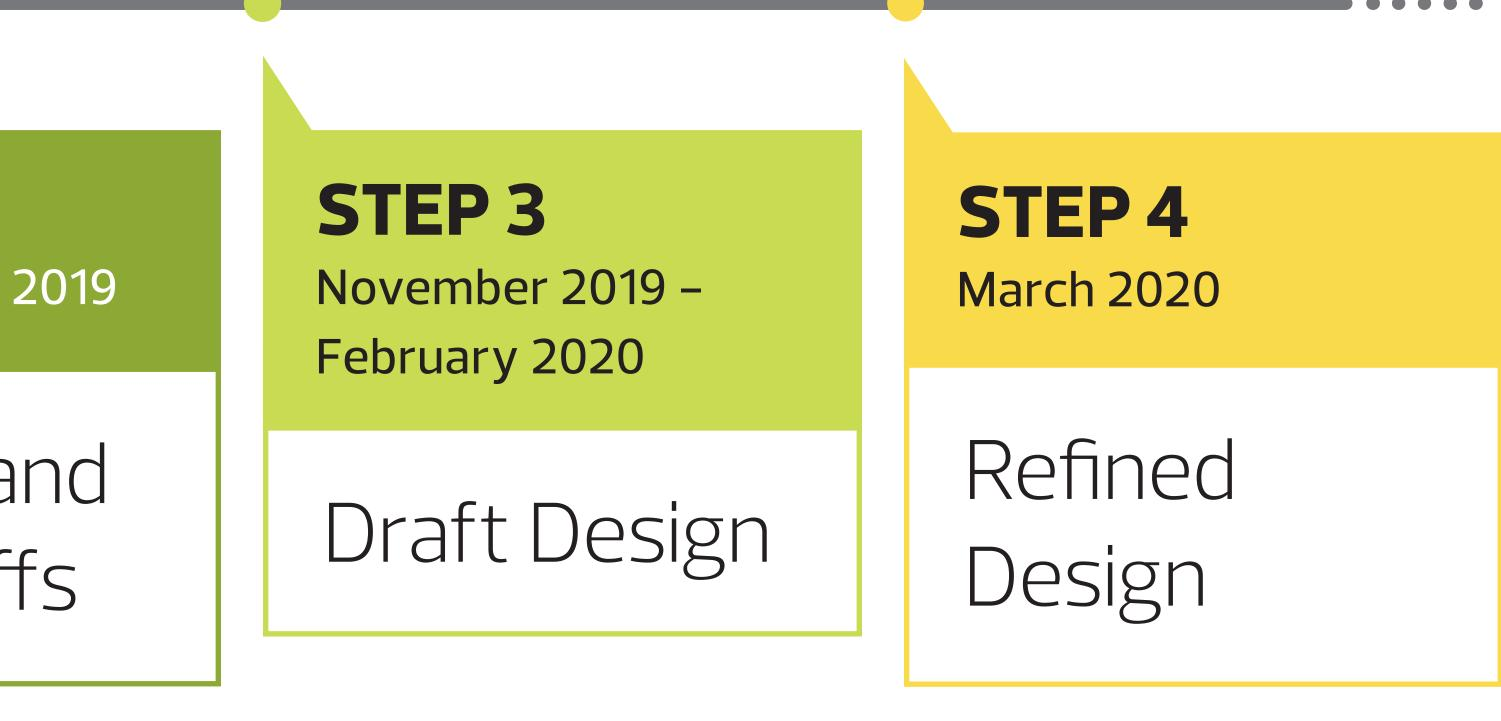
## Project Phase 1: Concept -Engagement Schedule

### **WE ARE HERE**

**STEP1** November 2018 – April 2019

Visioning, Issues and Opportunities **STEP 2** May – October 2019

Options and Trade-Offs





# DRAFT Vision

interactions and a high quality of life.

strengthen its sense of community.

charm and distinct character.




- Garneau is a unique urban village—a welcoming neighbourhood where a diversity of people live, work, learn, shop and play, promoting friendly
- Pedestrian focused, the neighbourhood is safe, inclusive and accessible for all who walk, bike, drive and use transit, with inviting public spaces that
- Garneau embraces and enhances its beauty, and builds on its rich historic



# **DRAFT Principles**

- To provide a safe and enjoyable pedestrian experience that encourages walking.
- To design safe, user-friendly roadways and intersections that reduce vehicle speeds and discourage shortcutting.
- To provide safe connections to neighbourhood amenities and destinations for both active 3. and passive modes of travel.
- **4.** To provide infrastructure, street crossings and public spaces that are accessible and safe for all ages, genders and mobility levels, and in all seasons.
- To enhance/establish public spaces and parks that provide opportunities for community 5. gathering and recreation.
- To incorporate quality design that protects, preserves and enhances the neighbourhood's 6. history, beauty and natural elements.
- To prioritize parking for residents to access buildings on residential streets.







There is an opportunity to consider traffic calming as part of the Garneau Neighbourhood Renewal project. Traffic calming is a combination of physical traffic measures that address concerns with shortcutting and speeding on community streets. Traffic calming measures, at key locations, work together as a system to improve safety for all road users.

### Here are some examples of traffic calming measures:








Medians (University Avenue)





Raised Intersection (106 Street / 76 Avenue)



Curb Extension (Crestwood)




Raised Crosswalk (Laurier Heights)



Garneau is unique in that it already has some traffic calming measures on neighbourhood roads. These measures were installed at different times, but have been in place for more than 25 years.

- One-way streets 1.
  - deterrent to shortcutting traffic to/from the University area
- **2.** Chicanes
  - from 109 Street. Chicanes also slow traffic on 84 Avenue.
- Medians 3.
  - north-south shortcutting through Garneau and McKernan.

Learn more about this project: edmonton.ca/BuildingGarneau



A system of one-way streets was created in Garneau, north of 82 Avenue, as a

Chicanes were installed to discourage westbound shortcutting on 84 Avenue,

Medians were installed on University Avenue, at 110 Street and 111 Street, to prevent

