Pleasantview Neighbourhood Renewal **Updated final design**

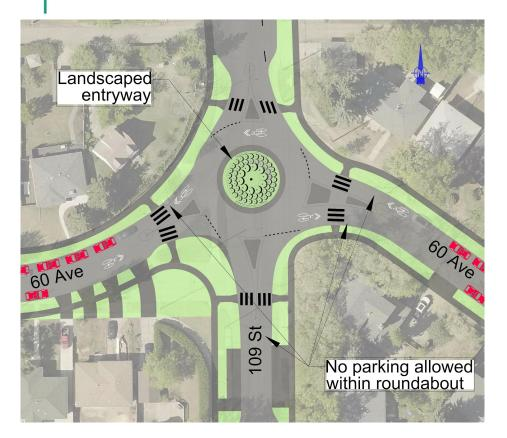
March 2022



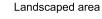
Driving and street crossings



109 Street and 60 Avenue







Sidewalk

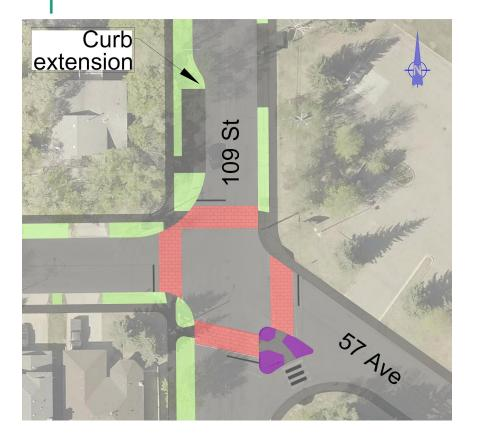
Shared roadway



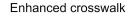
Parked vehicle



109 Street and 57 Avenue











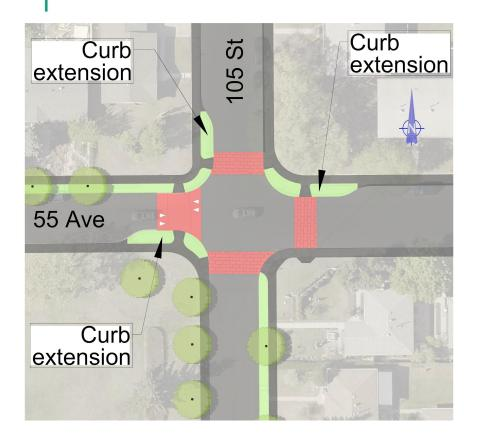


Sidewalk

Landscaped area

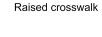


105 Street and 55 Avenue









Enhanced crosswalk

Sidewalk

New tree

New landscaped area



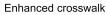
e



60 Avenue and 108 Street









Landscaped area

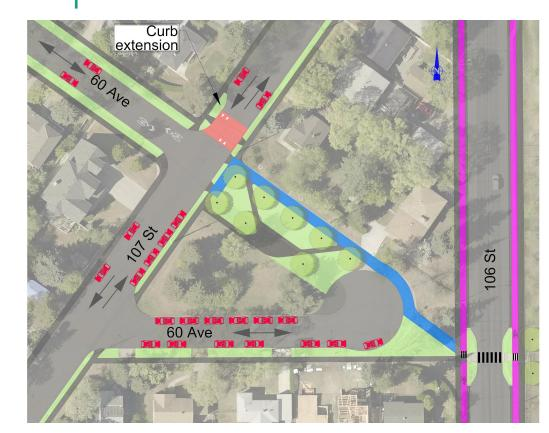
Shared roadway

Traveling vehicle

Parked vehicle



60 Avenue - East of 107 Street





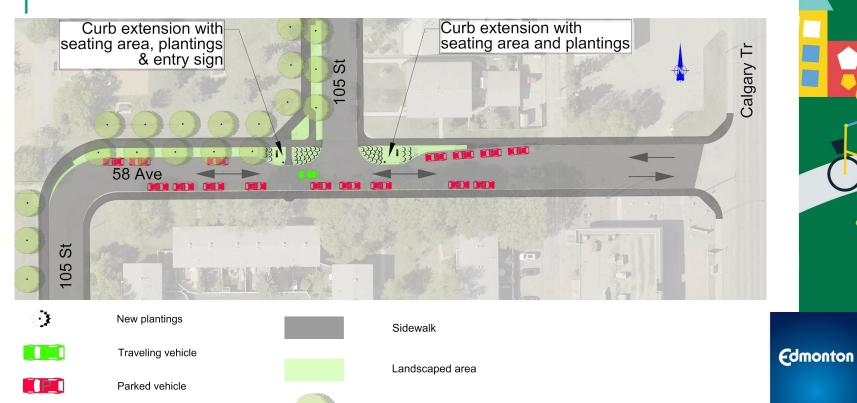




Direction of vehicle travel



58 Avenue and 105 Street



Direction of vehicle travel

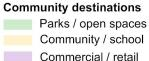
New tree

Biking and walking

Biking and walking connections



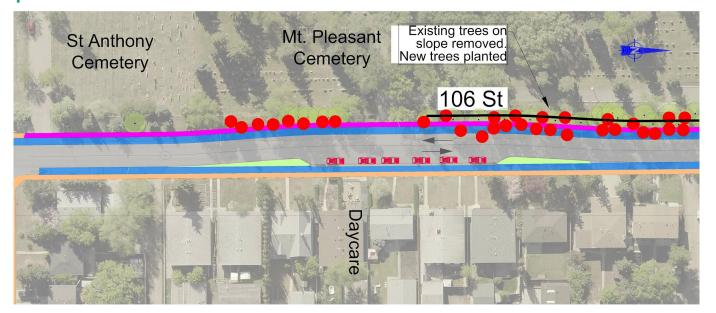




106 Street - 51 to 53 Avenue



106 Street - 53 to 54 Avenue





Raised bike lane



New sidewalk connection



Existing sidewalk connection



Landscaped area





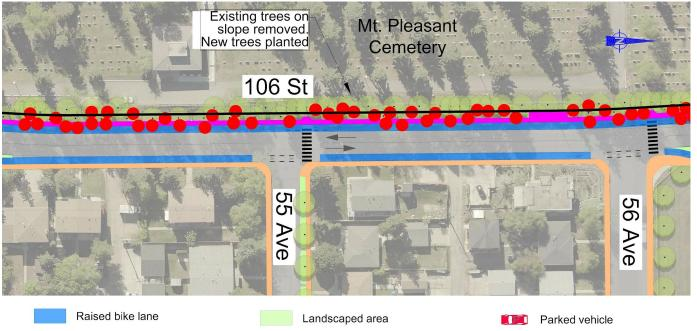
- Existing tree to be removed
- **Retaining Wall**



- Parked vehicle
- Direction of vehicle travel



106 Street - 54 to 56 Avenue





New sidewalk connection



Existing sidewalk connection

Shared-use path



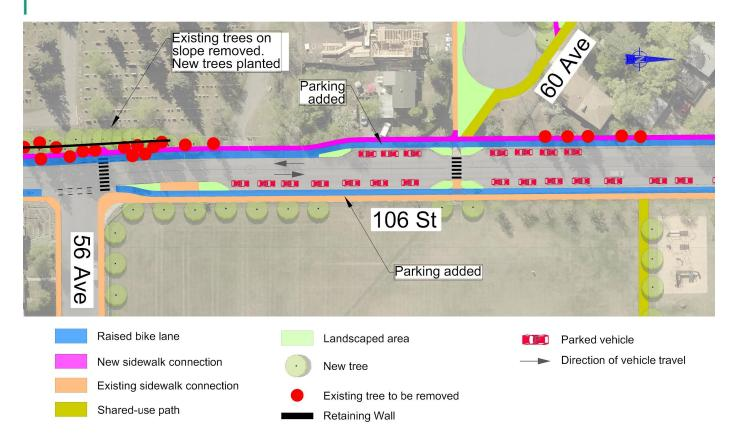


Existing tree to be removed

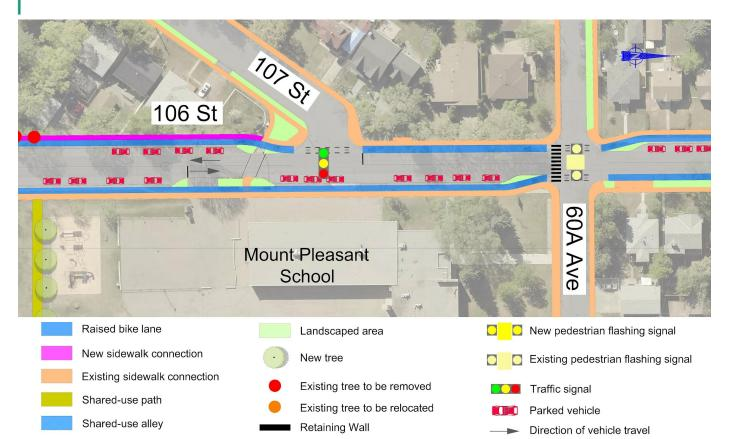
- **Retaining Wall**

Direction of vehicle travel

106 Street - 56 to 60 Avenue



106 Street - 60 to 60A Avenue





106 Street - 60A to 61 Avenue









Parks and open spaces



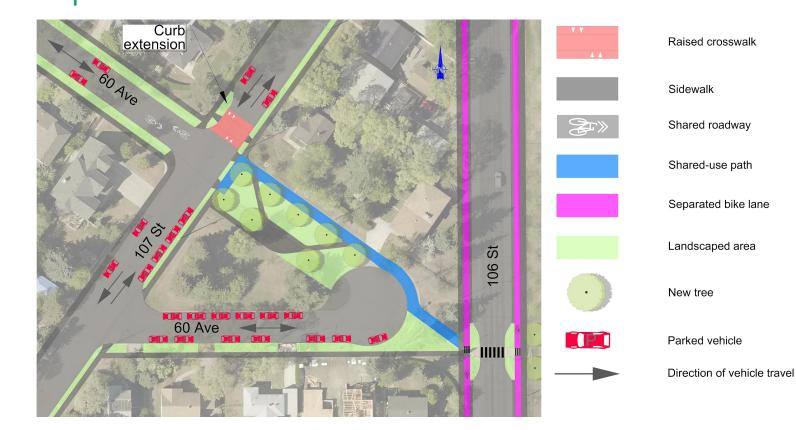
Mount Pleasant Park








60 Avenue and 107 Street Parklet





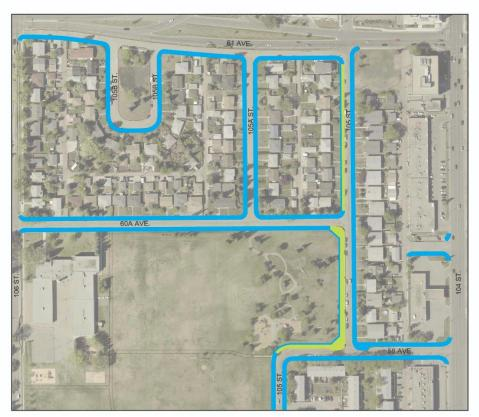
60 Avenue and 107 Street Parklet -Seating View



60 Avenue and 107 Street Parklet -Street View



Treed Boulevards - Northeast Pleasantview



New boulevard area for tree plantings

Sidewalk



Treed Boulevards - Southeast Pleasantview



New boulevard area for tree plantings

Sidewalk

Treed Boulevards - Before and After







Thank you

edmonton.ca/BuildingPleasantview

