

February 2023

Learn more at edmonton.ca/ActiveTransportation

1 SHARE YOUR VOICE SHAPE OUR CITY



Project background

- The City of Edmonton is expected to grow to two million people in the coming decades
- The City Plan recognizes the need to meet current and future mobility demands with safe and convenient transportation options for all users (walking, cycling, wheeling, taking public transit and driving)
- Active transportation networks must be enhanced and expanded



SHARE YOUR VOICE SHAPE OUR CITY

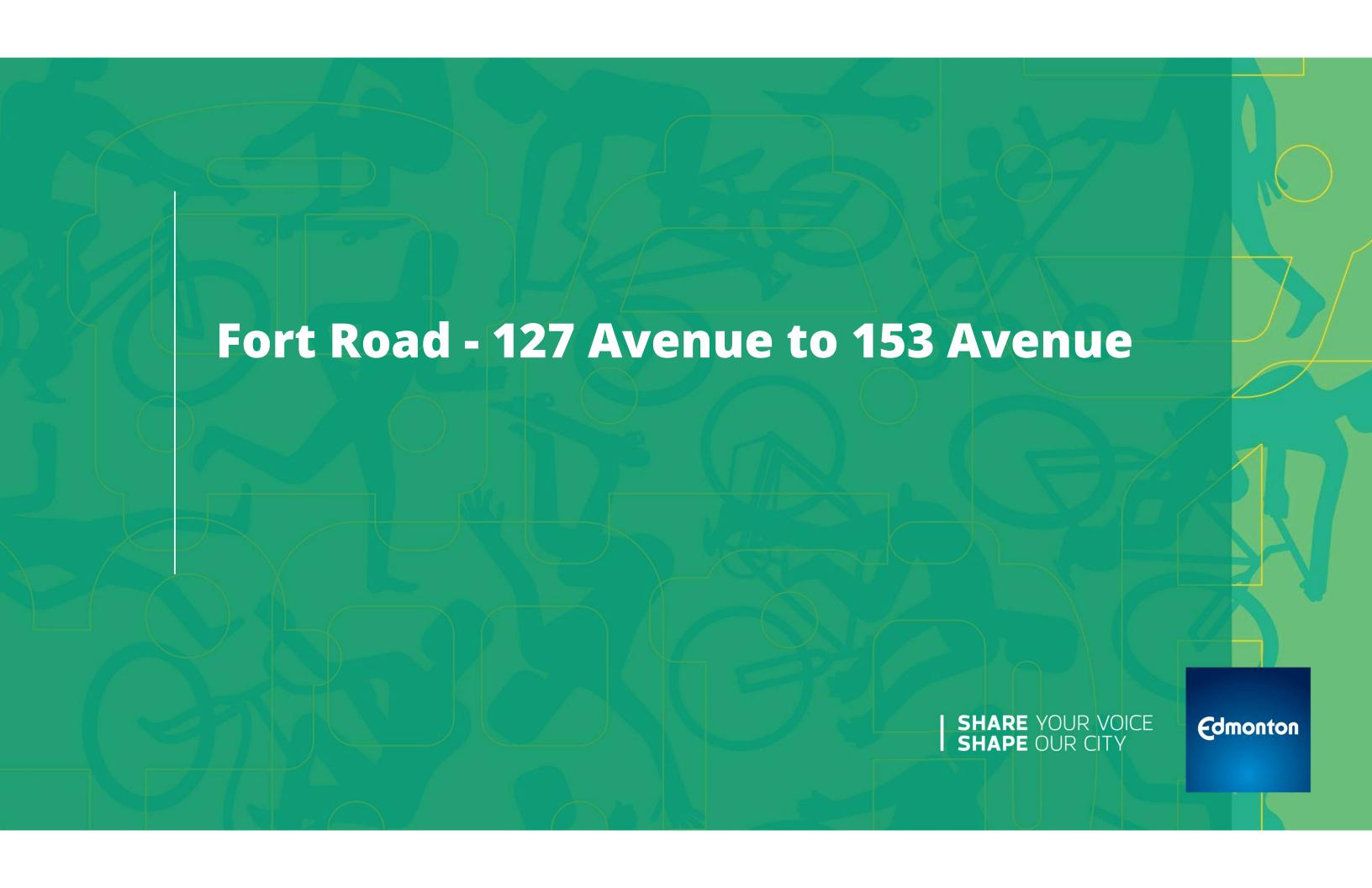


Project scope

- Planning and design of active transportation infrastructure along the following arterial corridors:
 - Fort Road 127 Avenue to 153 Avenue
 - 127 Street Yellowhead Trail to 137 Avenue
 - 106 Street Princess Elizabeth Avenue to 118 Avenue
 - 102 Avenue 136 Street to 139 Street
 - o 100 Avenue 102 Street to 103 Street
- All locations are identified as either future routes or missing links in the City's **Bike Plan**
- There is currently no timeline for construction

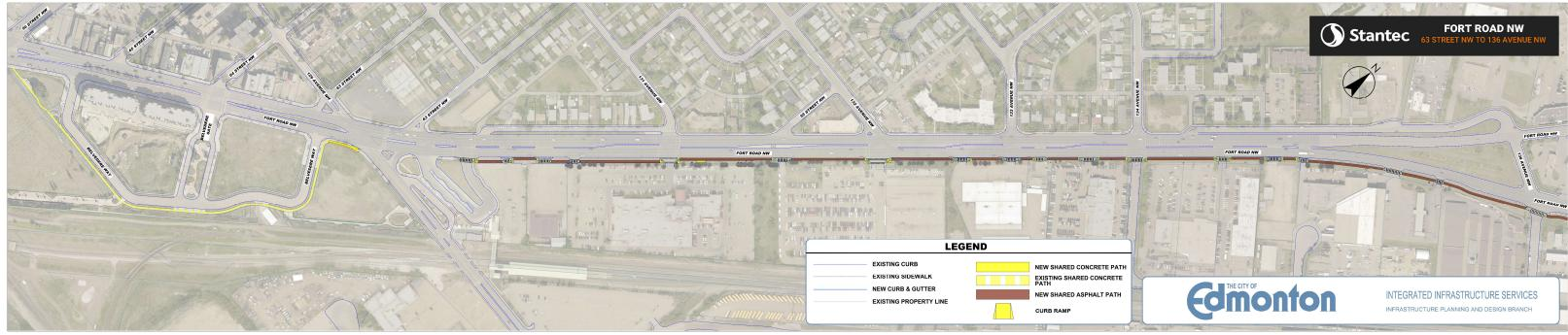






Fort Road design










Fort Road design

- Shared pathways on east side of Fort Road from 129 Avenue to 153 Avenue
- Shared pathways on west side of Fort Road from 137 Avenue to 153 Avenue
- Includes short east-west connections between the two pathways along the north sides of 137 Avenue, 50 Street, and 144 Avenue
- North of 50 Street, ditches will be realigned, with the pathway on the far side of the ditch from the roadway

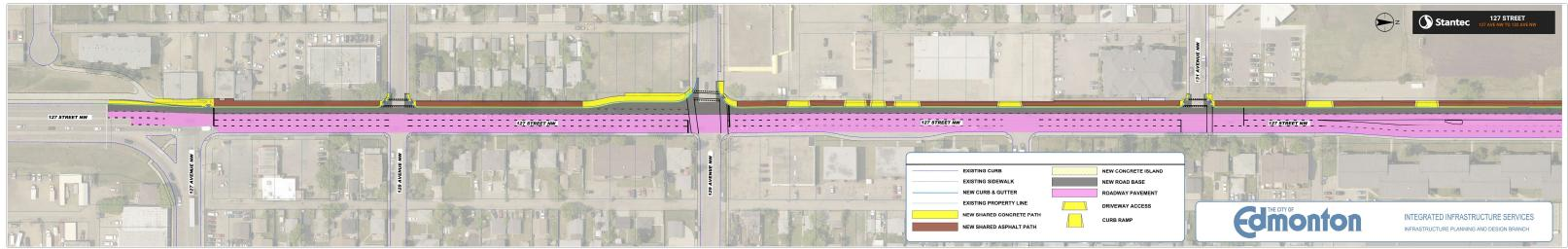
| SHARE YOUR VOICE | SHAPE OUR CITY





127 Street design









127 Street design

- Shared pathway along the west side of 127 Street from 127
 Avenue to 137 Avenue
- Requires narrowing and reconstruction of southbound lanes
- Requires realignment of west retaining wall at 127 Avenue intersection to rectify existing pinch point

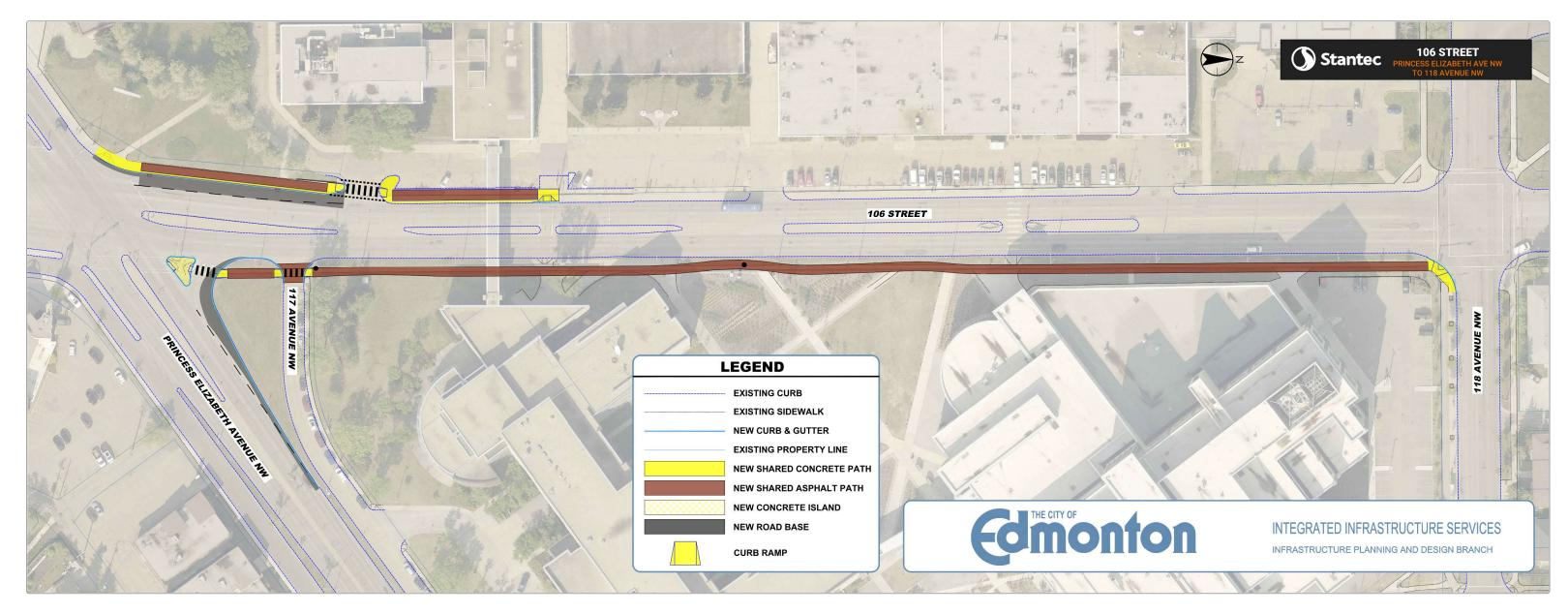














106 Street design

- Shared pathway along the east side of 106 Street from Princess Elizabeth Avenue to 118 Avenue
- Shared pathway along the west side of 106 Street from Princess Elizabeth Avenue to the existing pedestrian crossing approximately 140m to the north
- Reconstruction of the westbound right turn lane at the 106 Street
 / Princess Elizabeth Avenue intersection

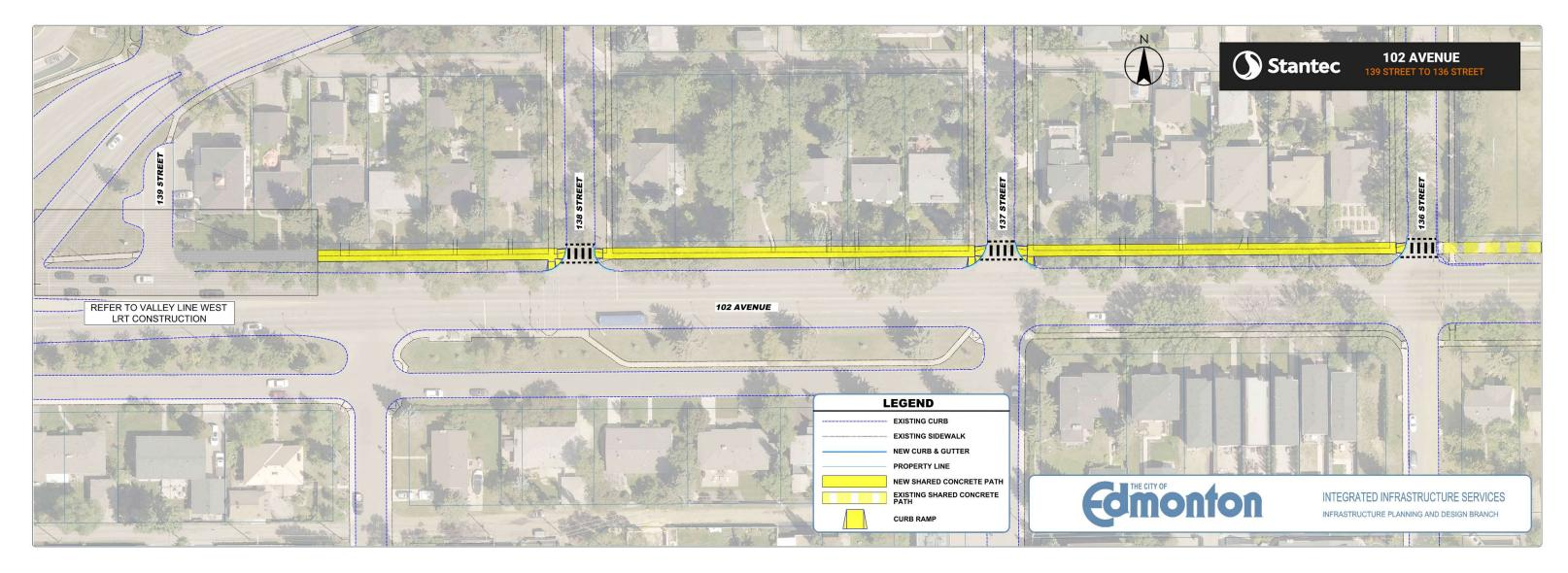














102 Avenue design

- Shared pathway along the north side of 102 Avenue from 136
 Street to 139 Street
- Future coordination required with the Valley Line West LRT to the west
- No changes to the roadway







100 Avenue design





100 Avenue design

- Protected two-way bike lane along the north side of 100
 Avenue from 102 Street to 103 Street
- Requires narrowing of lanes
- Future coordination required with future mobility projects to the east
- Intersection improvements at the 103 Street intersection, including new bike boxes and high visibility bike conflict pavement markings on the west and north legs.

I SHARE YOUR VOICE SHAPE OUR CITY





Next steps

 Timelines for detailed design and construction of the project will be confirmed





