

Little Italy

Giovanni Caboto Park is located in the heart of Little Italy on 95th Street. The park provides recreational opportunities and a public green space for the neighbourhood. Built in 1913, Caboto Park now features a recently installed splash park and modernized play area. In the park sits a statue of Frank Spinelli, who opened the Italian Centre Shop in 1959. Caboto Park and its surrounding area hosts numerous festivals and events throughout the year designed to celebrate the neighbourhood. These include the Winter Lights Festival in February, the Heart of the City festival in June, and the East Meets West event in late August.

At the East end of McCauley is the site of Commonwealth Stadium, built to host the 1978 Commonwealth Games. The stadium is located adjacent to the existing Clarke Stadium which opened in 1938. Commonwealth has hosted many major events including the IAAF World Championships (2001), The Rolling Stones, CFL Grey Cup and the 1st regular-season outdoor NHL hockey game, the Heritage Classic (2003).

The Commonwealth Community Recreation Centre includes an aquatic centre with a lane pool, leisure and tot pool, whirlpool, steam room and waterslide, a field house with artificial turf, a fitness centre, jogging track, and a number of multi-purpose

McCauley residents say they "...are proud of McCauley as a vibrant, safe, colourful ,and diverse neighbourhood. We embrace ideals of community connectedness and vitality for all those who walk our sidewalks, reside in our homes, work and shop in our businesses, and are cared for in our neighbourhood."

Welcome to the neighbourhood! **Enjoy your stay!**



Walking... a healthy journey!

Ranked the number one activity of choice among Canadians, walking is a prescription for improved health and wellness. Walk briskly for 30 minutes a day, 5 days a week, and minimize your risk for cardiovascular disease, stroke, Type 2 diabetes and some types of cancer. Additional benefits include weight management, blood pressure control and boosting good cholesterol (HDLs).

Other benefits of walking:

- Releases the body's tension and stress.
- Refreshes the mind and body, especially when walking outdoors.
- Allows you to connect with your community.
- Offers an excellent way to socialize with family and/or
- Increases "eyes on the street", enhancing community safety.

HOPE Mural



Walking with your Dog 🤽

Edmonton has over 40 locations where you can enjoy your walk while your dog is off-leash. Please remember that all sites where dogs are permitted to be off-leash are multiuse areas used by all. Your dog must be leashed when not in a designated off-leash area. The dog icons shown on this map are placed in the approximate location of each off-leash area, but do not show the precise boundaries. For more information, including details on off-leash boundaries, check the Parks for Paws Brochure or go to edmonton.ca (keyword off-leash)

There are 1,440 minutes in a day, schedule 30 of them for walking!



About the Community Walking Maps

780-944-5339 edmonton.ca/walkedmonton

our website for links to other walking resources, maps, grass roots resources and building civic support. Check out together to build a more walkable community by providing Walk Edmonton is an initiative bringing Edmontonians



COMMUNITY WALKING MAP

McCauley





Chinatown

The McCauley community was founded in 1935 and takes its name from Matthew McCauley, a well known businessman who later became Edmonton's first mayor. The McCauley neighbourhood is in the heart of Edmonton and sits just east of the downtown core. It is a community known for its diversity of residences, businesses and cultures.

The City of Edmonton, incorporated in 1892, grew up around 97th Street. In 1912, a street car began providing accessible transportation for the many new immigrants and workers moving into the neighbourhood. With the increase in residents, a multitude of churches and cathedrals sprung up throughout the neighbourhood. 96th street, also known as Church Street, has been featured in Ripley's Believe It Or Not because of its high density of churches. There are more than fifteen churches that line the street, including the beautiful brick structure of Sacred Heart Church of the First Peoples, built in 1913.

Post World War II, the existing Chinatown expanded, increasing its presence in McCauley and Little Italy saw similar growth during this period. Traveling down 97 Street between 105 A Avenue and 107 Avenue, you will find Chinatown North, the third largest Chinatown in Canada. The striking Harbin Gate marks the location of the Southern section that is located on 97 Street and 102 Avenue. In the Northern stretch of Chinatown, you unique produces, merchandise and traditional Chinese Medicine. Chinatown meets with 107th Avenue, named Avenue of Nations in 2008 to acknowledge the various ethnicities and cultures that contribute to the neighbourhood.

780-406-8530 moo.deaqedelonoornomba

Bus Programs Get involved with Walk to School Week and Walking School

moo.deaqeda

(Safe Healthy Active People Everywhere) adeus



NWALK canadawalks.ca Canada Walks

UWALK.ca

6469-724-087 centre4activeliving.ca

Blberta Centre for Active Living

Other Walking Resources

Walkedmonton@edmonton.ca

more about creating a map. community has an edition of this map series or to find out walkable communities. Contact us to find out if your Edmonton and local Community groups to promote guides. Each map is created as a joint project of Walk This Community Walking Map is part of a series of walking

walking groups and places to walk in Edmonton.

Walk Edmonton

780-423-4567 Police Complaint Line

Police/Ambulance/Fire

Emergency Contacts

נזנ וופט City Information

> 0464-894-087 Weather

180-442-5311 beoA muibet2 00011

Commonwealth Community Recreation Centre

7883-364-087 edmonton.ca/McCauley

City of Edmonton – McCauley Revitalization

6987-727-087/220-824-087 mos.notnombasilatisviv

Viva Italia District Association

brz@telus.net 8292-824-087 Edmonton, Alberta TSH oN4

Chinatown and Area Business Association

bmcnews.org

901 - 4996 tos

Boyle McCauley News

mccauleycl.com 780-428-5332

Edmonton, Alberta T5H 2E3 10826 – 95 Street WW Basement

McCauley Community League

0007-364-087 Edmonton, Alberta TSJ 2V4 7 Sir Winston Churchill Square

Stanley A. Milner Branch Edmonton Public Library

6604-964-084 Edmonton, Alberta T5G 1L5 11255 – 95 Street

Sprucewood Branch Edmonton Public Library

Local Contacts

McCAULEY

Legend



Accessible Route











Childcare Centre



Coffee Shop





Community Garden



ETS Bus Transit





Heritage Building





Heritage Tree



Late Night Store



LRT Station

Museum



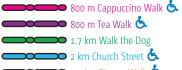
Off-Leash Area

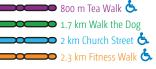



Pharmacy



Picnic Site

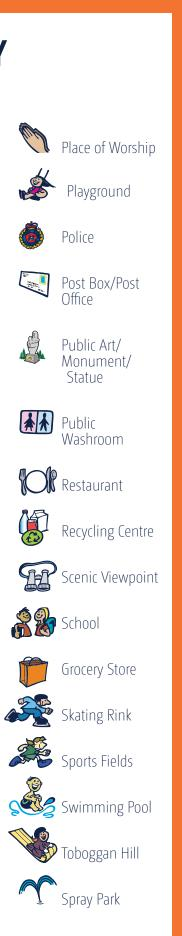







Kilometres

0.375 Kilometres = About 5 minutes walking About 500 steps walking About 1.5 minutes cycling
















Frank Spinelli Statue, Giovanni Caboto Park



Dawson Park