Local Contacts

Alberta Avenue Community League

9210 – 118 Avenue 780-477-2773 info@albertaave.org

Delton Community League

12325 – 88 Avenue 780-477-3326

Eastwood Community League

11803 – 86 Street 780-477-2354 ewcl@telus.net

Elmwood Park Community League

12505 – 75 Street 780-479-1035 epcl@shawbiz.ca

Parkdale-Cromdale Community League

11335 – 85 Street 780-471-4410 parkdalecromdale@shaw.ca

Spruce Avenue Community League

10240 – 115 Avenue 780-471-1932 spruce.avenue@gmail.com

Westwood Community League

12139 – 105 Street 780-474-1979 westwoodcommunity2@gmail.com

Sprucewood Library

11555 – 95 Street 780-496-7099 www.epl.ca

Alberta Avenue Business Association

780-471-2602

www.alberta-avenue.com

Kingsway Business Association

780-454-9716 info@kingswayba.ca www.kingswayba.ca

Eastwood Community Police Station

11845 – 81 Street 780-496-8502

General Contacts

City Information

Call 311 311@edmonton.ca www.edmonton.ca

Weather

780-468-4940

Emergency Contacts

Police/Ambulance/Fire

911

Police Complaint Line 780-423-4567

Walking Resources

Active Edmonton

www.activedmonton.ca 780-448-4555

Alberta Centre for Active Living

www.centre4activeliving.ca 780-427-6949

Canada Walks

www.canadawalks.ca



Local dog walking group on 118 Avenue

Walking Resources

Walkable Edmonton

Walkable Edmonton is an initiative bringing Edmontonians together to build a more walkable community by providing grass roots resources and building civic support.

www.edmonton.ca/walkable 780-944-5339

Shape

(Safe Healthy Active People Everywhere)

www.shapeab.com

Get involved with Walk to School Week and Walking School Bus Programs

edmonton@shapeab.com 780-406-8530

Walking Map Survey

We would like to hear from you! We would like you to complete a brief survey to get your feedback about this walking map. By completing the survey you will have an opportunity to win either a \$100 gift certificate to a local business (early bird prize; draw date August 31, 2010) or a mountain bike and helmet (grand prize; draw date September 30, 2010). For more information about the survey or if you would like a paper copy please phone 780-492-1947.



UNIVERSITY OF ALBERTA



06/2010

Edmonton

Funding for this project was provided by the Community Health and the Built Environment Project which was funded by Heart and Stroke Foundation of Canada and the Canadian Institute of Health Research.



Thank you to the many volunteers — adults, youth and children alike — who contributed their time, energy and enthusiasm to this great Avenue Community Walking Map!

Photos supplied by Rebecca Lipiatt-Long and Dawn Freeman

Dawn Freeman, Resident of Alberta Avenue Community

Our **Avenue** communities are some of the hidden jewels in Edmonton's crown. History combines with modern, beauty with everyday, and nature with urban sprawl - in the outer inner city we have it all. Take a walk in the neighbourhood and see for yourself!

Westwood community is home to Beechmount Cemetery, Edmonton's first municipal cemetery opened in 1914, which makes for a lovely place to walk in all seasons. The community is also known for its great ornamental pool for those hot summer days and skating year round at the indoor Westwood Arena.

Spruce Avenue is also a community that loves activity and boasts some of the nicest ice in the city on its rink built for hockey and curling. With support from many community members, its community league is creating a fantastic green space, playground and community centre that will serve its resident well for many years to come.

In 1961, after years of discussion, the residents of **North Delton** established their own community league, and a rink and hall were built at **Delton Park** in 1962. **Delton** has an active sports scene with soccer all year round and hockey in the winter. In 2009 they built a brand new regulation size rink, worthy of the NHL itself.

The **Parkdale** and **Cromdale** neighbourhoods became an amalgamated Community League in 1986 to share their resources of buildings and people. One of the highlights of the area is the ease of access to the trails of the beautiful River Valley and **Kinnaird Ravine**. **Parkdale's** walkability only increased in 2009 with the addition of completely new sidewalks and curb cutouts into the streets.

The area of **Elmwood Park** started life in 1945 as land developed under the Veteran's Land Act for use by discharged military personal. Today the area is known for its beautiful yards and friendly neighbours, as well as its straw built eco friendly community league building and renovated spray deck, built in 2006 and 2010 respectively.

Both **Alberta Ave** and **Eastwood** residents like their green space and parks and Eastwood's spray deck is a constant winner with area kids in the summer. **Alberta Avenue** supports the idea of a walkable community with a year round Farmers Market and is a lynch-pin in the blossoming arts community being created in the 118 Avenue area.

The neighbourhoods of **Alberta Avenue** (formerly known as **Norwood**) and **Eastwood** are some of the oldest in the city, with development beginning in 1894 and 1906 respectively. Their mature tree-lined boulevards and majestic 2 and 3 story turn of the century houses are a gift in an area so conveniently located to downtown.

The diversity of the eight neighbourhoods surrounding the stretch of 118 Ave now commonly referred to as **The Ave** make for a wonderful and interesting community that really seems to focus on connection.

CommunityWalking Map

The Avenue Communities:

Alberta Avenue, Cromdale, Delton, Eastwood, Elmwood Park, Parkdale, Spruce Avenue, Westwood

Communities on Foot Series



Walk through Kinnaird Ravine

About the Communities on Foot Map Series

The Communities on Foot series are walking guides, created as a joint project of Walkable Edmonton, Active Edmonton and local Community Leagues to promote walkable communities.


Contact us to find out if your community has an edition of this map series or to find out more about creating a map.

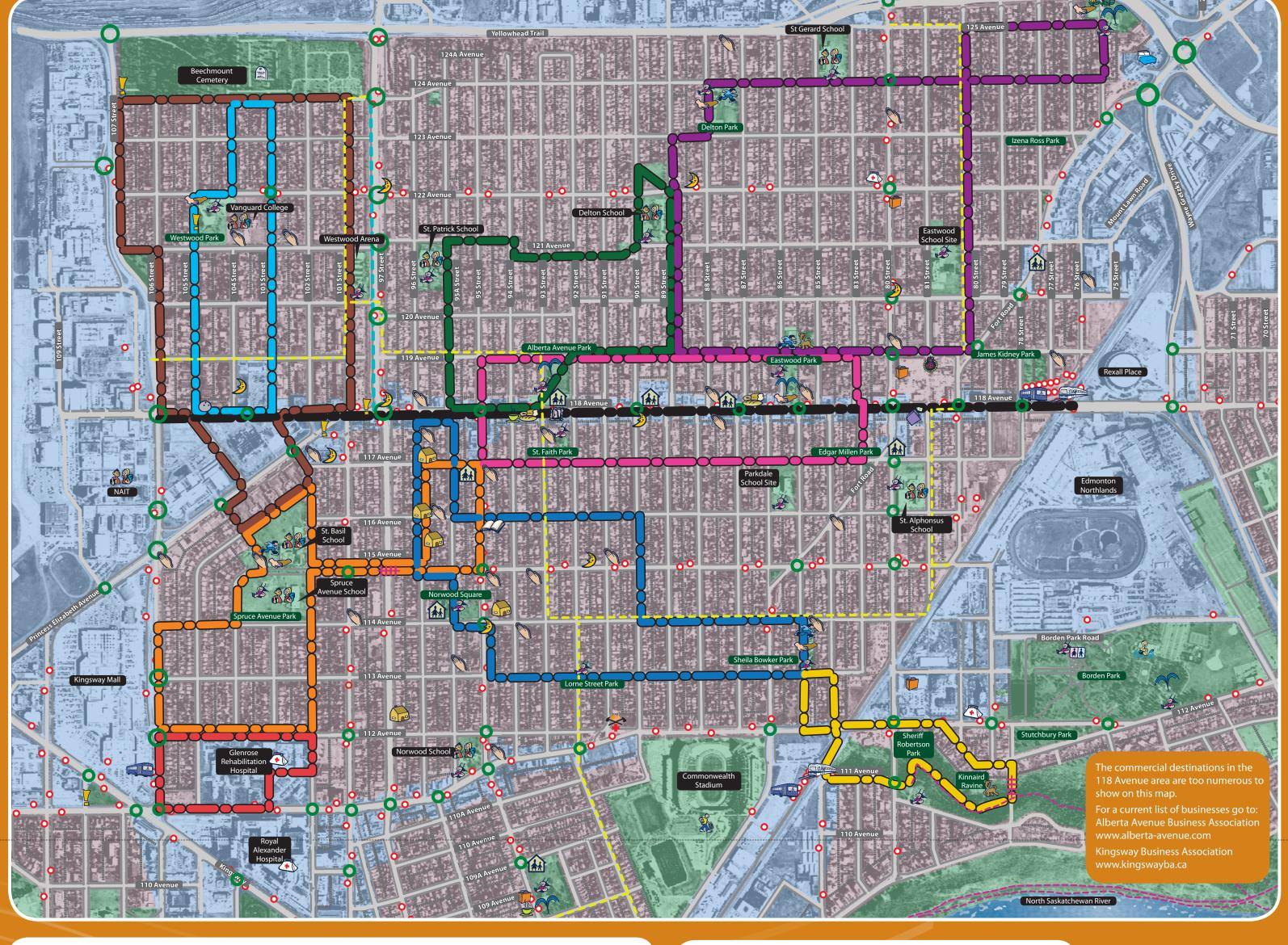
Walkableedmonton@edmonton.ca 780-944-5339

www.activedmonton.ca 780-496-1144



Festival on the Avenue































Coffee Shop













Grocery Store



Library

Off-Leash Area

Health Centre/Medical



Recreation Facility







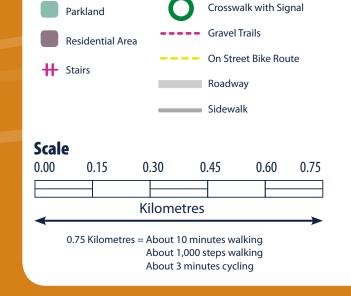
Public Service

Point of Interest









Bike/Taxi/Bus Lane

Commercial



3.0 km

3.1 km

4.1 km

4.2 km

• 4.3 km

5.0 km

3.0 km (one way)



