Capital Line LRT Extension



Safety Considerations

Factors to Consider

Crime Indicators and Data Comparison

Crime Triangle

CPTED



Factors to Consider



- Crime and disorder statistics should not be viewed in isolation
- Larger context includes;
 - time
 - geography
 - economic conditions
 - social conditions
 - demographics



Factors to Consider



- Additional contributing factors
 - development and densification
 - target rich environments
 - anomalous occurrences
 - social norms



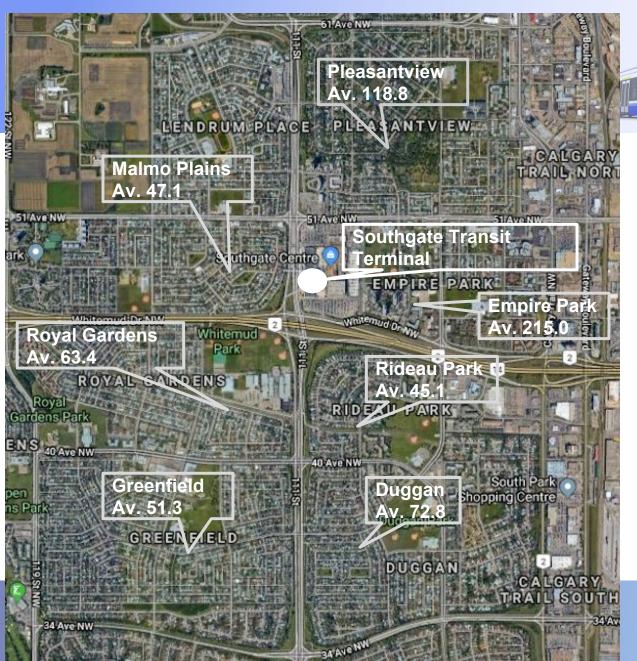
Area of Study



- Communities Surrounding Southgate Terminal
 - Pleasantview
 - Malmo Plains
 - Empire Park
 - Royal Gardens
 - Rideau Park
 - Greenfield
 - Duggan

- Communities Surrounding Century Park Terminal
 - Sweet Grass
 - Steinhauer
 - Blue Quill
 - Ermineskin
 - Skyrattler
 - Keheewin
 - Bearspaw

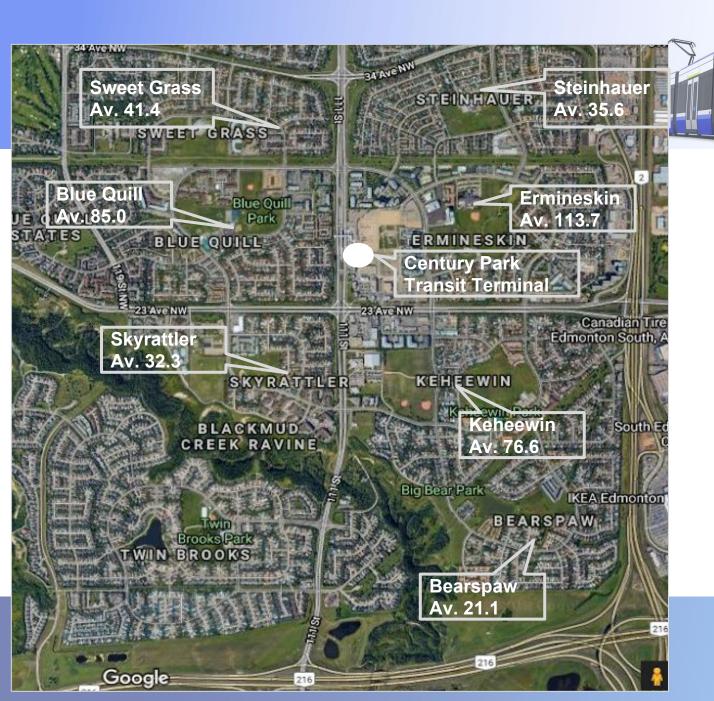






Communities
Surrounding
Southgate Terminal
2009-2017

Edmonton



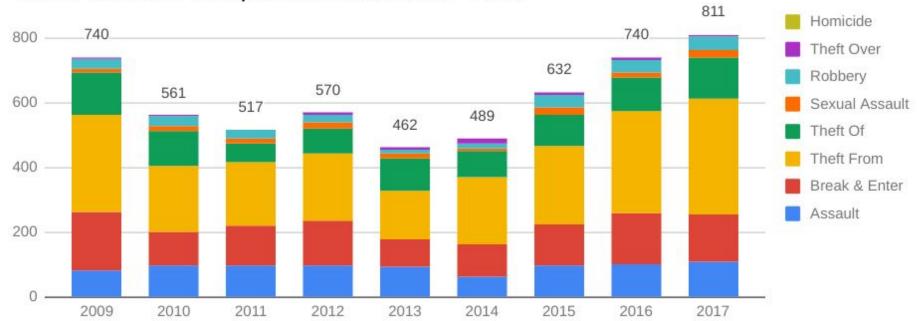
Communities
Surrounding
Century Park
Terminal
2009- 2017

Edmonton

Historic Crime Indicator Data Southgate Area



Communities Surrounding Southgate Terminal Crime Indicator Comparative Data 2009 - 2017



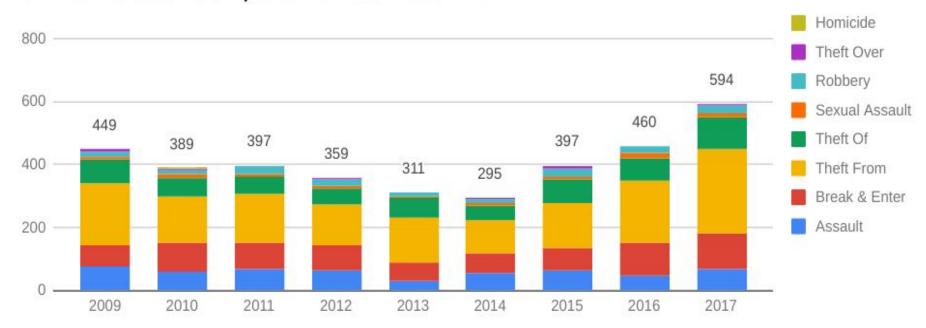
https://dashboard.edmonton.ca/dataset/EPS-Neighbourhood-Criminal-Incidents/xthe-mnvi/data



Historic Crime Indicator Data Century Park Area



Communities Surrounding Century Park Terminal Crime Indicator Comparative Data 2009 - 2017



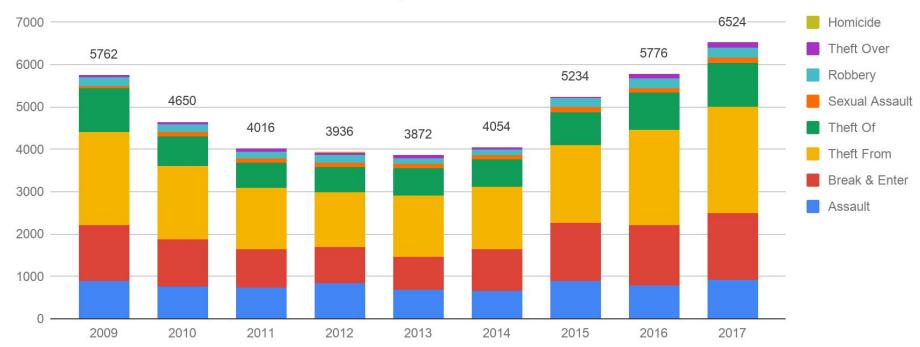
https://dashboard.edmonton.ca/dataset/EPS-Neighbourhood-Criminal-Incidents/xthe-mnvi/data



Historic Crime Indicator Data Southwest Division



Southwest Division Crime Indicator Comparative Data 2009 - 2017



https://dashboard.edmonton.ca/dataset/EPS-Neighbourhood-Criminal-Incidents/xthe-mnvi/data



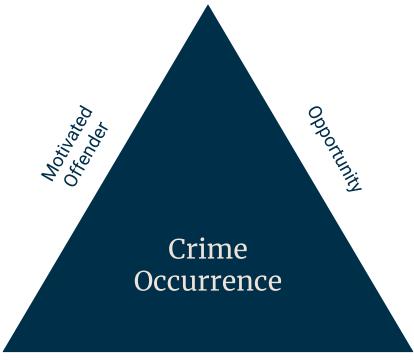


Critically think about what factors may be impacting each of the communities or crime indicators



Crime Triangle





Suitable Target



Based on Rational Choice Theory

Viewed as an effective means of enhancing community safety



- Proponents believe that an environments susceptibility to criminal behaviour is reduced through the application of strategies in the following categories;
 - Surveillance
 - Access Control
 - Territoriality
 - Maintenance
- Bolstering protective factors in the built environment increases the risks associated with disorder and criminal behaviour and encourages prosocial activity

Edmonton

- Surveillance
 - Natural and Mechanical
 - Keeping intruders under observation (real or perceived)
 - Allows users to anticipate their surroundings

- Clear sightlines
- Effective lighting



- Access Control
 - Allow access only to areas under surveillance
 - Eases access for intended users
 - Entry control measures (fencing, gates, landscaping)
 - Formal guardians



- Territoriality and Ownership
 - Claiming ownership of one's own property and thereby defining changes from public space to semi-private to private space
 - Signals that some takes responsibility for the area
 - Signage
 - Space making
 - How space in intended to be used/expected behaviours



- Maintenance
 - Consistent upkeep
 - Signals sense of responsibility
 - Responds to Broken Windows Theory
 - Provides overall positive impression



Capital Line LRT Extension



Connie Marciniuk

Community Safety Liaison

SW Neighbourhood Empowerment Team

Citizens Services | Social Development

780-975-3921

connie.marciniuk@edmonton.ca

